#### Site Allocations June 2013

1. Are you a resident of Rawdon?		
Answer Options	Response Percent	Response Count
Yes	98.8%	484
No	1.2%	6
	swered question	484
8	skipped question	0

2. What are your views on future housing requirements			
Answer Options	Response Percent	Response Count	
Rawdon needs a mix of new housing Rawdon needs "first time buyer" housing Rawdon needs family housing Another statement (please write below)	26.7% 10.5% 11.2% 51.6%	119 47 50 230	x
Another statement	answered question skipped question	263 446 40	231 alternate cor

Number	Response Date			Another statement	Categories	None needed
	1			M no new housing		х
	2			M does not need a		
	3	-		M none needed u		
	4	-		M if rawdon needs	•	
	5					e developed further
	6	-			•	ble areas. not on are
	7	-			•	o maintain its village
	8	•		M brown field site		
	9	-		M needs no furthe	•	X
1		-			•	iety of housing type:
1		-				ng. this might be firs loped and green are
1				M I think rawdon h		
1		-		M it is difficult to k	-	
1				M rawdon shouldr		
1				M rawdon already	•	
1				M why does rawd		
1				M no new houses	•	
1				M brownfield only		
2	0			M rawdon full		х
2	1	Jul 25,	2013 3:35 P	M no further hous	ing	Х
2	2	Jul 25,	2013 3:27 P	M any developme	nt must be kept v	within reason - bear
2	3	Jul 25,	2013 3:23 P	M we cannot abso	orb any more traf	fic which new housi
2	4	Jul 25,	2013 2:56 P	M Rawdon does n	ot need any furth	ner development un
2	5	Jul 25,	2013 2:50 P	M a mix of new fai	mily housing	
2				M There are many		
2						entity as a village a
2						· public transport, rc
2	9	Jul 25, 2	2013 10:37 A	M Little/none? No	t aware of any ho	ou x

30	Jul 25, 2013 10:04 AM	The unique character of Rawdon would be adverse
31	Jul 25, 2013 9:35 AM	
32	Jul 25, 2013 9:33 AM	Rawdon already has had a lot of new housing arou
33	Jul 25, 2013 9:24 AM	I think that there is adequate hous x
34	Jul 25, 2013 9:23 AM	Cottage style retirement housing
35		We do not believe that Rawdon nex
36		rawdon does not need more housix
37		Rawdon "village" doesn't need mc x
38		rawdon can only cope with additional housing if the
39		rawdon is already busy and over subscribed - so n
	-	
40	-	Rawdon doesn't need any mass n x
41		rawdon doesn't need more housing - it is already ov
42		greenfield sites should be protected
43		especially family housing with decent sized plots
44	Jul 24, 2013 1:40 PM	leave rawdon as it is x
45	Jul 24, 2013 1:36 PM	but it needs to be quality housing
46	Jul 24, 2013 1:35 PM	rawdon has sufficient housing x
47	Jul 24, 2013 1:32 PM	need to consider the local area though
48		The infrastructure does not allow 1x
49	•	radwon doesn't need more housesx
50	-	no more houses needed x
51	•	rawdon doesn't need any more ho x
52		should have first time buyer and houses with a spec
53		no more houses needed x
54		common sense no more houses n x
55		Rawdon big enough no more hous x
56		Rawdon has quite enough housin(x
57		already over congested
58		Rawdon does not need anymore cx
59		not until infrastructure improves
60		Smaller retirement housing (not flats) to free up far
61		first thought - there are already su x
62	-	no more houses needed x
63	-	no more houses needed x
64	Jul 24, 2013 12:59 PM	Rawdon needs new housing for over fifties
65	Jul 24, 2013 12:57 PM	rawdon has enough housing x
66	Jul 24, 2013 12:56 PM	rawdon is village no more houses needed
67	Jul 24, 2013 12:52 PM	no more housing x
68	Jul 24, 2013 12:51 PM	rawdon is full x
69	Jul 24, 2013 12:49 PM	no more houses needed x
70	-	insufficient infrastructure
71	-	rawdon has more than enough x
72	Jul 24, 2013 12:41 PM	-
73	-	already adequate housing x
74		infrastructure projects should be approved first
75	Jul 24, 2013 12:35 PM	
76	Jul 24, 2013 12:30 PM	
77	-	-
78	Jul 24, 2013 12:29 PM	
	Jul 24, 2013 12:26 PM	
79		does rawdon need more housing?x
80		insufficient infrastructure
81		Rawdon does not need more hous x
82		Rawdon does not need any substax
83		Rawdon needs no more housing x
84		enough homes to meet demand x
85	Jul 24, 2013 10:43 AM	Rawdon doesn't need any more h x

86		unsuitable for housing due to traffic issues
87		Rawdon has plenty of houses for :x
88		Rawdon needs minimal no of good quality housing
89		Rawdon has more than enough hex
90	Jul 24, 2013 10:27 AM	
91		Rawdon infrastructure cannot support significant in
92	Jul 24, 2013 10:01 AM	-
93		Rawdon does not need any new h x
94		Rawdon does not need any more x
95	•	I don't see how Rawdon can accorx
96		no does not need, congested already
97		including social housing to be provided by the authorial
98	Jul 24, 2013 9:30 AM	Rawdon has been built up enough. We need to prot
99	Jul 24, 2013 9:17 AM	Rawdon has enough houses for a small village
100	Jul 24, 2013 9:15 AM	No further housing should be allowed to be built the
101	Jul 24, 2013 9:12 AM	No further houses needed x
102	Jul 24, 2013 9:04 AM	Roads are already chaotic. Each new house seems
103	Jul 24, 2013 8:56 AM	infrastructure will not support more housing
104	Jul 23, 2013 3:38 PM	no more will loose village character
105	Jul 23, 2013 3:36 PM	Rawdon is a village and would be ruined with more
106	Jul 23, 2013 3:33 PM	Rawdon does not need additional housing - would I
107	Jul 23, 2013 3:24 PM	maybe some 'first time' otherwise no!
108	Jul 23, 2013 3:17 PM	without additional employment oppertunities housin
109	Jul 23, 2013 3:13 PM	Non high rise flats for young/elderly
110		Don't need any schools full, keep fields and semi ru
111	Jul 23, 2013 1:27 PM	
112	Jul 23, 2013 1:24 PM	insufficient infrastructure
113	Jul 23, 2013 1:21 PM	no more housing required x
114		Don't know if Rawdon needs new x
115		safeguard the surrounding countryside from further
116		no more housing required x
117		small developments would put less pressure on loc
118		no more housing required x
119	Jul 23, 2013 12:07 PM	
120	-	enough housing, too much traffic, keep green belt
121		Rawdon does not need any furthe x
122		rawdon needs no more housing x
123		rawdon needs no housing, alreadyx
124	-	how assessed and by whom?
125	-	we don't need new housing x
126	Jul 23, 2013 11:09 AM	-
127		we need housing already here not to be taken by pe
128		Rawdon does not need a high levex
129	Jul 23, 2013 10:42 AM	Rawdon is a mature village and needs very little de
130	•	rawdon has sufficient housing any additional buildir
131	-	rawdon does not need more housix
132		I don't know if rawdon needs more housing
133	-	rawdon needs no more housing x
134		there is no requirement for further x
135	Jul 23, 2013 9:22 AM	· ·
136		most importantly affordable
137		There are plenty of brownfield sites inner city
138		Rawdon does not have facilities to accommodate a
139	-	I am not certain rawdon needs fur x
140	•	Roads and schools (people parking round schools
141		sufficient housing already exists x
-	,,	<b>č</b>

142	Jul 22, 2013 3:09 PM improve transport infrastructure before anymore ho
143	Jul 22, 2013 3:04 PM no future housing requirments
144	Jul 22, 2013 2:51 PM does rawdon need new housing?
145	Jul 22, 2013 2:49 PM no more houses x
146	Jul 22, 2013 2:42 PM Rawdon needs no more housing, schools, docotrs,
147	Jul 22, 2013 2:41 PM Rawdon doesn't need new housin x
148	Jul 22, 2013 2:40 PM Rawdon does not need more housing aireborough
149	Jul 22, 2013 2:37 PM rawdon is already adequately provx
150	Jul 22, 2013 2:34 PM rawdon does not need any new hcx
151	Jul 22, 2013 2:34 PM no more building x
152	Jul 22, 2013 2:31 PM not required unless more roads built
153	Jul 22, 2013 2:27 PM rawdon does not need anymore housing
154	Jul 22, 2013 2:18 PM An architect told me 50 years ago x
155	Jul 22, 2013 2:06 PM I am not convinced that Rawdon nx
156	Jul 22, 2013 1:59 PM No new housing developments should be built in Ra
157	Jul 22, 2013 1:06 PM but not on green fields
158	Jul 22, 2013 12:58 PM No suitable land - there is more st x
159	Jul 22, 2013 12:49 PM rawdon is already congested as it is, it needs no mo
160	Jul 22, 2013 12:48 PM I am not convinced that Rawdon nx
161	Jul 22, 2013 12:45 PM Do not really feel any additional hix
162	Jul 22, 2013 12:45 PM Does Rawdon need more housing x
163	Jul 22, 2013 12:44 PM rawdon cannot support any more housing due to in
164	Jul 22, 2013 12:41 PM Rawdon does not need any type c x
165	Jul 22, 2013 12:39 PM Rawdon only needs small in fill housing
166	Jul 22, 2013 12:36 PM the infrastructure etc just about copes with the num
167	Jul 22, 2013 12:35 PM I don't feel that rawdon needs anymore housing, the
168	Jul 22, 2013 12:33 PM The roads are close to gridlock, schools are full, a
169	Jul 22, 2013 12:32 PM none required, it needs to keep its character
170	Jul 22, 2013 12:29 PM Rawdon is built up enough, if any x
171	Jul 22, 2013 12:22 PM Rawdon needs green spaces for families to be outd
172	Jul 22, 2013 12:20 PM Not need more housing, lack of infrastructure, scho
173	Jul 22, 2013 12:19 PM would like assurances over infrastructure, roads etc
174	Jul 22, 2013 12:16 PM doews rawdon really need new hc x
175	Jul 22, 2013 12:15 PM Rawdon has enough housing x
176	Jul 22, 2013 12:13 PM there is no need for further housin x
177	Jul 22, 2013 12:12 PM Rawdon doesnt need more housir x
178	Jul 22, 2013 12:00 PM I don't think Rawdon needs any hox
179	Jul 22, 2013 11:59 AM Rawdon is sufficently built up as it x
180	Jul 22, 2013 11:57 AM No new housing in Rawdon without improved infras
181	Jul 22, 2013 11:55 AM Access out of rawdon at peak times is difficult maki
182	Jul 22, 2013 11:54 AM Rawdon is big enough x
183	Jul 22, 2013 11:53 AM Does not need more housing x
184	Jul 22, 2013 11:52 AM needs no further housing x
185	Jul 22, 2013 11:49 AM rawdon annot sustain any further lx
186	Jul 22, 2013 11:47 AM rawdon does not need new housir x
187	Jul 22, 2013 11:45 AM All three
188	Jul 22, 2013 11:35 AM Rawdon doesn't need any new ho x
189	Jul 22, 2013 11:33 AM does it need any new houses, it is a village
190	Jul 22, 2013 11:33 AM Rawdon needs high quality, select properties not fla
191	Jul 22, 2013 11:21 AM New to area
192	Jul 22, 2013 11:20 AM Rawdon doesn't need any new ho x
193	Jul 22, 2013 11:19 AM Rawdon needs no new housing x
194	Jul 22, 2013 11:15 AM No additional housing is required ix
195	Jul 22, 2013 11:11 AM Infrastructure, esp the road network in and around l
196	Jul 22, 2013 11:08 AM Social (low rent) housing for low paid
197	Jul 22, 2013 11:08 AM None Required x
107	

198	3 Jul 22, 2013 11:02 AN	Excessive traffic congestion on A65 does not warra
199	Jul 22, 2013 11:01 AN	each site to, as far as possible, to provide a sense (
200	) Jul 22, 2013 10:58 AN	Rawdon does not have the capacix
20 <sup>-</sup>	Jul 22, 2013 10:57 AN	no further development - A65 already gridlocked
202	2 Jul 22, 2013 10:53 AN	don't know - does rawdon need m x
203	3 Jul 22, 2013 10:48 AN	Does not need new builiding x
204	Jul 22, 2013 10:44 AN	There should only be limited development as there
205	5 Jul 22, 2013 10:43 AN	any new houses should match the size of adjacent
206	5 Jul 22, 2013 10:38 AN	rawdon needs family housing
207	Jul 22, 2013 10:38 AN	Without knowing how oversubscribed or undersubs
208	Jul 22, 2013 10:37 AN	It doesn't need any x
209		Rawdon needs no more housing cx
210		Rawdon does not need more hous x
21		
212	-	minimal housing development because road traffic
213		Rawdon requires no further housi x
214	· · · · · · · · · · · · · · · · · · ·	Rawdon does not need huge deve x
215	-	rawdon needs a mix of new housing
216	-	Rawdon doesn't need any more hix
217	-	is there a housing shortage in Rawdon?
218	•	Not suitable for building on x
219	•	no new housing needed x
220	•	New housing will require more amentities (doctors,
22	•	5-6 bedroom houses for blended or extended famili
222	•	As the A65 runs through Rawdon, all development
223		Rawdon is not in need of any morex
224	•	Rawdon will lose its identity and become part of the
225		We do not want any more housing in the area at all
226	-	Rawdon is pretty big now, I don't t x
227	-	Rawdon has plenty of housing sui x
228	-	Rawdon cannot support more hou x
229	•	I don't think Rawdon needs more Ix
230	•	why do we need more housing, to x
23		is there evidence that Rawdon nex
232		Rawdon needs no housing x
233		I think rawdon has sufficient x
234	-	Rawdon doesn't need anymore hc x
235		Rawdon needs infrastructure first ie no traffic jamsr
236	5 Jul 22, 2013 7:51 AN	we have no room for more housing x
237	7 Jul 22, 2013 7:44 AN	not sure it needs any x
238	3 Jul 19, 2013 2:36 PN	Rawdon is splitting at the seams ax
239	Jul 19, 2013 2:25 PN	judging by the number of 'For sale x
240	) Jul 19, 2013 1:55 PN	Rawdon is already over populated with regards to s
24	Jul 19, 2013 1:53 PN	Does Rawdon need further housir x
242	2 Jul 19, 2013 1:50 PN	Rawdon needs no further housing x
243	3 Jul 19, 2013 1:47 PN	Local infrastructure to be improved first
244	Jul 19, 2013 1:29 PN	Rawdon needs no MORE housing, local amenities
245	5 Jul 18, 2013 4:06 PN	Rawdon does not need large hous x
246		no housing - no infrastructure to support it
247		the infrastructure is not there to support new house
248		Rawdon doesn't need any new ho x
249		traffic congestion and poor transport links mean the
250		None Required - full up x
25 <sup>-</sup>	· · · · · · · · · · · · · · · · · · ·	we don't need more housing in this area. The infras
252	· · · · · · · · · · · · · · · · · · ·	rawdon does not need any more hx
253		no new housing - maintain green spaces

254	Jul 11, 2013 9:39 AM Does Rawdon really need any nevx
255	Jul 11, 2013 9:08 AM no more housing x
256	Jul 9, 2013 8:17 PM The local infrastructure is at breaking point and car
257	Jul 9, 2013 4:48 PM Rawdon does not "need" new hou x
258	Jul 8, 2013 8:49 PM Small scale quality family housing
259	Jul 2, 2013 7:18 PM Rawdon is fully developed and needs no new hous
260	Jul 2, 2013 3:15 PM Rawdon does NOT need more housing. There is no
261	Jun 27, 2013 10:32 AM Rawdon doesnt need any more hcx
262	Jun 24, 2013 5:14 PM Rawdon is built up enough, no horx
263	Jun 22, 2013 8:32 PM Rawdon is a beautiful village and building on the fer
	130

139

### 3. What size of sites do you think any housing should be built on?

Answer Options	Response Percent	Response Count	
A few larger sites	2.7%	12	
Only small sites	54.8%	246	
A mix of large and small sites	10.9%	49	
Another statement (please write below)	31.6%	142	131 alternate cor
Another statement		162	
	answered question	449	
	skipped question	37	

Number	Response Date		Another statement	Categories	none
	1	Jul 25, 2013 7:08 PN			
	2	Jul 25, 2013 7:03 PN		spacing, not cra	mmed in
	3	Jul 25, 2013 7:01 PN			
	4	Jul 25, 2013 6:47 PN	-		
	5	Jul 25, 2013 6:42 PN		our village feelir	ng
	6	Jul 25, 2013 6:11 PN			
	7	Jul 25, 2013 6:08 PN			х
	8	Jul 25, 2013 5:41 PN			х
	9	Jul 25, 2013 4:56 PN		<i>.</i>	. Х
	10	Jul 25, 2013 4:53 PM			
	11	Jul 25, 2013 4:38 PM		•	
	12	Jul 25, 2013 3:45 PM		poiling countrysi	de preferably brow
	13	Jul 25, 2013 3:42 PM			
	14	Jul 25, 2013 3:39 PM			
	15	Jul 25, 2013 2:56 PN			X
	16	Jul 25, 2013 2:21 PN			
	17 18	Jul 25, 2013 1:39 PN			e alleady
	19	Jul 25, 2013 10:04 AN			it should be small
	20	Jul 25, 2013 9:33 AN Jul 25, 2013 9:27 AN		, ,	
	21	Jul 25, 2013 9:27 AM		wherever possib	X
	22	Jul 25, 2013 9:24 AM			^
	23	Jul 25, 2013 9:08 AN		village	
	24	Jul 24, 2013 2:42 PN		village	x
	25	Jul 24, 2013 2:05 PN			~
	26	Jul 24, 2013 1:40 PN		only	
	27	Jul 24, 2013 1:35 PN			nbelt land over ne
	28	Jul 24, 2013 1:30 PM			
	29	Jul 24, 2013 1:29 PN		uld	х
	30	Jul 24, 2013 1:28 PM			
	-				-

31	Jul 24, 2013 1:20 PM	no more houses needed	х
32	Jul 24, 2013 1:19 PM	no more houses needed	Х
33	Jul 24, 2013 1:13 PM	no more houses needed	Х
34	Jul 24, 2013 1:13 PM	if the land is greenbelt it should be	X
35	Jul 24, 2013 1:10 PM	no more houses needed	Х
36	Jul 24, 2013 1:04 PM	none	х
37	Jul 24, 2013 1:01 PM	none	Х
38	Jul 24, 2013 1:00 PM	brown sites	
39	Jul 24, 2013 12:57 PM	only small brownfield sites, not ca	rving up fields and
40	Jul 24, 2013 12:56 PM	no more houses needed	X
41	Jul 24, 2013 12:51 PM	rawdon is full	х
42	Jul 24, 2013 12:44 PM	none	х
43	Jul 24, 2013 12:39 PM		х
44	Jul 24, 2013 12:37 PM	e e e e e e e e e e e e e e e e e e e	
45	Jul 24, 2013 12:29 PM		
46		sites that need redeveloping regar	rdless of size
47	-	spaces should be left free	
48		none, but if they have to build sma	x
49		provided there is no greenbelt/fiel	
50		None Rawdon is already overbuilt	
51		enough homes to meet demand	X
52	Jul 24, 2013 10:43 AM	-	x
53	Jul 24, 2013 10:41 AM		x
54	Jul 24, 2013 10:38 AM		x
55	Jul 24, 2013 10:27 AM		x
56		Land that already has a building o	
57	Jul 24, 2013 9:46 AM		// IL
58		brownfield with assessment for im	nact to infrastruct
59	Jul 24, 2013 9:15 AM		
60		-	X
61	-	No further houses needed	X I domogo to the ou
	Jul 23, 2013 3:33 PM	extremely limited building to avoid	-
62 62	•		х
63 64		none keep rawdon green	
64 65	Jul 23, 2013 1:36 PM		X
65		only demolition of unsuitable sites	
66		······································	X
67	-	none to prevent neighbouring villa	
68	•	no more housing required	X
69 70	Jul 23, 2013 12:07 PM	e e e e e e e e e e e e e e e e e e e	Х
70	-	brown filed protect green belt	
71	Jul 23, 2013 12:00 PM		X
72	•	not sure what is meant by large or	
73	Jul 23, 2013 11:18 AM		X
74	-	size is not the issue, location is w	
75	-	development of small sites only th	hat fit in area large
76	-	whats small, whats large	<i>.</i> .
77	-	a65/ring road must be improved b	efore any more he
78		none of the proposed sites	Х
79		rawdon is a village not a town	
80	Jul 23, 2013 10:20 AM		х
81	Jul 23, 2013 9:22 AM	-	x
82		local infrastructure can't cope with	
83		There should be a freeze until fac	•
84		again - not sure rawdon needs an	•
85		None the roads are congested as	Х
86	Jul 22, 2013 3:18 PM	brownfield sites	

87	Jul 22, 2013 3:04 PM	none x
88	•	
89	· · · · · · · · · · · · · · · · · · ·	n/a but as small as possible x
90	Jul 22, 2013 2:37 PM	
91	Jul 22, 2013 2:34 PM	
92		not required unless more roads bix
93		
94	· · · · · · · · · · · · · · · · · · ·	
95	•	No suitable land - there is more st x
96 97	•	maximum of 2 houses on any of the 9 sites propose
98	•	
99	Jul 22, 2013 12:44 PM	
100		
100	Jul 22, 2013 12:36 PM	
102	•	I don't feel that rawdon needs any x
103	•	
104	•	none required, it needs to keep its x
105	-	no further housing should be built x
106	-	-
107	-	probably none but if any then sma x
108	Jul 22, 2013 12:13 PM	there is no need for further housin x
109	Jul 22, 2013 12:12 PM	more exclusive and high value homes
110	Jul 22, 2013 12:00 PM	If building goes ahead only small sites should be us
111	Jul 22, 2013 11:59 AM	Rawdon is sufficently built up as it x
112	Jul 22, 2013 11:57 AM	No new housing in Rawdon withorx
113	-	small parcels of brownfield land should be redevelo
114	-	where suitable assessments have been made
115		needs no further housing x
116		
117		
118	-	
119	-	No more houses should be built o x
120		Infrastructure, esp the road netwo x
121 122	Jul 22, 2013 11:08 AM Jul 22, 2013 11:08 AM	10 year programme to build 200 low rent houses ea
122	•	
123		
124	•	
126	•	
127		with exception of riverside mill
128	•	
129	•	
130		
131	Jul 22, 2013 10:30 AM	
132	Jul 22, 2013 10:26 AM	Quality and character of build is more important tha
133	Jul 22, 2013 10:23 AM	No more houses x
134	Jul 22, 2013 10:18 AM	ex industrial sites
135		no new housing needed x
136		Traffic congestion is experienced throughout the ler
137	•	small site only therefore more restrictive on size an
138	· · · · · · · · · · · · · · · · · · ·	
139	•	
140	•	none but very small - individual if a
141		no further building. Recent builds x
142	Jui 22, 2013 9:22 AM	the size of site is less important than careful design

143	Jul 22, 2013 9:15 AM	Rawdon needs no housing x
144	Jul 22, 2013 8:15 AM	no other housing, should remain g x
145	Jul 22, 2013 8:03 AM	until all of the sites in Aireborough and its environs
146	Jul 22, 2013 7:55 AM	small brown field sites
147	Jul 22, 2013 7:51 AM	none x
148	Jul 19, 2013 2:25 PM	the above answer applies, ie none x
149	Jul 19, 2013 1:53 PM	
150	Jul 19, 2013 1:50 PM	Rawdon needs no further housing x
151	Jul 19, 2013 1:47 PM	Brown sites with existing access to services
152	Jul 19, 2013 1:29 PM	Rawdon needs no MORE housing x
153	Jul 18, 2013 3:56 PM	none around Rawdon x
154	Jul 18, 2013 3:53 PM	none x
155	Jul 18, 2013 3:36 PM	none x
156	Jul 18, 2013 12:00 PM	Only small brown belt sites - certainly not green bel
157	Jul 18, 2013 11:07 AM	No further developments should b x
158	Jul 12, 2013 8:40 AM	rawdon does not need any more h x
159	Jul 11, 2013 9:45 AM	infrastructure - roads/schools etc (x
160	Jul 9, 2013 4:48 PM	Infill sites have not been mentioned at all, but these
161	Jul 2, 2013 7:18 PM	There is no room for any further hox
162	Jul 2, 2013 3:15 PM	Large housing estates are not attractive to anyone.
		97

07

### 4. What size of sites do you think any housing should be built on?

Answer Options	Response Percent	Response Count
Brownfield only	62.9%	283
A mix of greenfield & brownfield sites	17.6%	79
Greenfield but not Greenbelt	3.1%	14
Another statement (please write below)	16.4%	74
nother statement		107
ar	nswered question	450
	skipped question	36

Number	Response Date		Another statement	Categories	brownfield
	1	Jul 25, 2013 7:08 PM	you need to expl	ain terminology	- many wont under
	2	Jul 25, 2013 7:01 PM	as above		
	3	Jul 25, 2013 6:57 PM	any area which h	nas been built or	n   x
	4	Jul 25, 2013 4:38 PM	the new housing	at Sandoz is en	ough no more
	5	Jul 25, 2013 3:23 PM	if any at all		
	6	Jul 25, 2013 3:06 PM	Rawdon is semi	rural and as suc	ch x
	7	Jul 25, 2013 2:56 PM	Rawdon is too h	eavily populated	ł
	8	Jul 25, 2013 2:21 PM	Houses that are	laying empty ne	e x
	9	Jul 25, 2013 9:48 AM	we should not lo	ose the Rawdor	Billing. This is use
	10	Jul 25, 2013 9:33 AM	but not sure I kn	ow the difference	e between green fie
	11	Jul 25, 2013 9:24 AM	only brownfield	sites should be o	co x
	12	Jul 25, 2013 9:08 AM	None		
	13	Jul 24, 2013 2:42 PM	none		
	14	Jul 24, 2013 1:36 PM	sites 1, 5, 8 & 9		
	15	Jul 24, 2013 1:34 PM	proper brown sit	es not farming la	an x
	16	Jul 24, 2013 1:31 PM	never green belt		
	17	Jul 24, 2013 1:28 PM	none, green belt	/green fields sho	ould be preserved,
	18	Jul 24, 2013 1:19 PM	none		
	19	Jul 24, 2013 1:13 PM	no more in rawd	on will destroy c	haracter
:	20	Jul 24, 2013 1:10 PM	no more houses	needed	

21	Jul 24, 2013 1:05 PM	definitely not greenbelt
22	Jul 24, 2013 1:01 PM	
23		no more houses needed
24	Jul 24, 2013 12:51 PM	
25	Jul 24, 2013 12:44 PM	
26	Jul 24, 2013 12:39 PM	-
27	Jul 24, 2013 12:19 PM	
28		None Rawdon is already overpopulated
29		enough homes to meet demand
30	Jul 24, 2013 10:43 AM	
31	Jul 24, 2013 10:41 AM	
32		brown sites only not green belt, m x
33	Jul 24, 2013 10:27 AM	
34 35	Jul 24, 2013 10:09 AM	Land that already has a building o x
36		brown and green field sites not green belt
37	Jul 24, 2013 9:20 AM	
38	Jul 23, 2013 3:33 PM	-
39	-	odd existing plots for 2to4 new buix
40		none but definately not greenfield and greenbelt
41	Jul 23, 2013 1:27 PM	, , ,
42		There are large numbers of brown x
43	-	no more housing required
44	-	redevelopment of existing building x
45		no more housing required
46	Jul 23, 2013 12:07 PM	- ·
47		convert empty pubs/shops into ho x
48	Jul 23, 2013 11:18 AM	
49	Jul 23, 2013 11:14 AM	
50	Jul 23, 2013 10:24 AM	don't build revamp all the boarded x
51		brownfield only in exceptional circ x
52	Jul 23, 2013 10:14 AM	see 1 and 3
53	Jul 23, 2013 9:22 AM	
54	-	brownfield preferably x
55		Derelict buildings re use what is a x
56		If any - only sites with derelict buil x
57		existing run down or derelict sites x
58		greenfield but not greenbelt
59	Jul 22, 2013 3:04 PM	
60	Jul 22, 2013 2:49 PM	
61	Jul 22, 2013 2:37 PM	
62	Jul 22, 2013 2:34 PM	
63	-	does not clarify difference between definitions
64	Jul 22, 2013 2:27 PM	
65		only if small and adjacent to existing development
66 67	Jul 22, 2013 1:59 PM	
67 68	Jul 22, 2013 1:06 PM	-
69		rawdon is already congested and needs no more ho Keep our green fields - the lungs of the city
70		no sites suitable in rawdon
70	Jul 22, 2013 12:44 PM	
72		Areas requiring regeneration and x
73	Jul 22, 2013 12:33 PM	
74		greenfield not greenbelt
75		Rawdon is sufficiently built up as it is. It already mer
76		where suitable assessments have been made
	,,,,,,,	

77	Jul 22, 2013 11:52 AM needs no further housing
78	Jul 22, 2013 11:46 AM greenfield but not green belt
79	Jul 22, 2013 11:33 AM no sites are suitable as we don't need any more hou
80	Jul 22, 2013 11:19 AM None all are unsuitable
81	Jul 22, 2013 11:15 AM No more houses should be built on any sites in Rav
82	Jul 22, 2013 11:11 AM Infrastructure, esp the road network in and around F
83	Jul 22, 2013 11:08 AM as necessary
84	Jul 22, 2013 11:08 AM None Required
85	Jul 22, 2013 11:02 AM None
86	Jul 22, 2013 10:58 AM None in Rawdon
87	Jul 22, 2013 10:57 AM see above + impact on schools, health centres etc
88	Jul 22, 2013 10:43 AM see letter
89	Jul 22, 2013 10:34 AM Not greenbelt
90	Jul 22, 2013 10:32 AM None
91	Jul 22, 2013 10:25 AM Greenfield and green belt are precious. Our Rawdc
92	Jul 22, 2013 10:14 AM no new housing needed
93	Jul 22, 2013 10:04 AM access roads must be considered with developmen
94	Jul 22, 2013 10:02 AM brownfields as they have already x
95	Jul 22, 2013 9:52 AM None at all
96	Jul 22, 2013 9:47 AM old sites or redundant areas ie boix
97	Jul 22, 2013 9:36 AM no more building
98	Jul 22, 2013 9:22 AM brownfield should be built on in pr x
99	Jul 22, 2013 9:15 AM Rawdon needs no housing
100	Jul 19, 2013 1:50 PM Rawdon needs no further housing
101	Jul 19, 2013 1:29 PM Rawdon needs no MORE housing, local amenities
102	Jul 18, 2013 3:56 PM one with an infrastructure to support it
103	Jul 18, 2013 3:36 PM none in rawdon
104	Jul 18, 2013 11:07 AM no further housing should be built
105	Jul 9, 2013 4:48 PM This repeats question 4 above. TIx
106	Jul 2, 2013 7:18 PM Same as above
107	Jul 2, 2013 3:15 PM as above
	00

## 5. Where do you think any housing should be built?

Answer Options	Response Percent	Response Count
Sites on the edge of Rawdon	21.4%	92
Sites within Rawdon	11.6%	50
A mix of locations	29.8%	128
Another statement (please write below)	37.2%	160
Another statement		181
	answered question	430
	skipped question	56

Number	Response Date		Another statement	Categories	
	1	Jul 25, 2013 7:03 PM	ie brownfield site	;	
	2	Jul 25, 2013 7:01 PM	rawdon and surr	ounding areas ha	ve enough new he
	3	Jul 25, 2013 6:53 PM	any brownfield s	ites	
	4	Jul 25, 2013 6:47 PM	wherever the sm	all brownfield site	es are
	5	Jul 25, 2013 6:26 PM	on suitable brow	nfield sites only	
	6	Jul 25, 2013 6:11 PM	as above		
	7	Jul 25, 2013 6:08 PM	none should be l	puilt	
	8	Jul 25, 2013 6:03 PM	Rawdon does no	ot need any new h	ousing, for each r
	9	Jul 25, 2013 5:41 PM	none, I think we	have enough	

23

10	Jul 25, 2013 4:56 PM	no where
11	Jul 25, 2013 4:53 PM	no where
12	Jul 25, 2013 4:38 PM	
13	Jul 25, 2013 3:45 PM	appropriate architecture for the area and sympathet
14	Jul 25, 2013 3:42 PM	where there are brownfield
15	Jul 25, 2013 3:39 PM	do not think there is room or facilities for more in Ra
16	Jul 25, 2013 3:27 PM	preferably where there are already bus routes to mi
17	Jul 25, 2013 3:23 PM	only small only brownfield sites
18	Jul 25, 2013 2:58 PM	see above, brownfield only
19	Jul 25, 2013 2:56 PM	no development
20		however I don't think the airborough region can sus
21		sites where the infrastructure, roads, transport, sch
22		Small brownfield and small infill sites
23		Preferably none - Rawdon area already over develo
24		under duress it has to be a mix
25	-	Rawdon is a small suburb
26	Jul 25, 2013 9:22 AM	
27	-	rawdon has too much traffic already and cannot cor
28		only brownfield sites in Rawdon
29		Not in Rawdon village
30	Jul 24, 2013 2:42 PM	
31	-	on sites where other houses/factories have been de
32	-	a much more "affordable" area - not rawdon
33	Jul 24, 2013 1:36 PM	
34	Jul 24, 2013 1:35 PM	
35		anywhere with existing development, no new buildi
36	Jul 24, 2013 1:31 PM	
37	Jul 24, 2013 1:29 PM	-
38	Jul 24, 2013 1:28 PM	
39	-	no more houses needed
40	-	
40	Jul 24, 2013 1:19 PM	sites that provide the best infrastructure (current)
42		
43		never mind rawdon what about boarded up housing Rawdon has sufficient housing - greenbelt/field pres
43 44		•••
44 45	Jul 24, 2013 1:10 PM	
		the roads within and surrounding Rawdon cannot consultation of the surrounding Rawdon cannot consultation of the surrounding Rawdon cannot construct the surrounding R
46 47	Jul 24, 2013 1:04 PM	
	Jul 24, 2013 1:01 PM	
48 49	-	I would prefer it if no new houses were built
	-	no more houses needed
50	Jul 24, 2013 12:44 PM	
51 52	Jul 24, 2013 12:43 PM	-
52	Jul 24, 2013 12:41 PM	-
53	-	where brown sites are
54	Jul 24, 2013 12:35 PM	
55	Jul 24, 2013 12:26 PM	
56 57	Jul 24, 2013 12:19 PM	
57		brownfield at edge of village
58		Owing to the number of new houses built over the la
59		Nowhere Rawdon's roads are gridlocked most of th
60		enough homes to meet demand
61		Nowhere near Rawdon
62 62	Jul 24, 2013 10:41 AM	
63	Jul 24, 2013 10:38 AM	
64		brown sites only not green belt, must prevent urban
65	Jul 24, 2013 10:32 AM	No more sites on or in Rawdon

66	Jul 24, 2013 10:27 AM	None
67	Jul 24, 2013 10:09 AM	Land that already has a building on it / to renovate/r
68	Jul 24, 2013 9:36 AM	no does not need, congested already
69	Jul 24, 2013 9:30 AM	Rawdon has been built up enough. We need to prot
70	Jul 24, 2013 9:15 AM	None of the above
71		No further houses needed
72	Jul 24, 2013 9:04 AM	As previously stated this area is already overbuilt
73	Jul 24, 2013 8:56 AM	away from leeds/a65 corridor
74	Jul 23, 2013 3:36 PM	no more locations in Rawdon
75	Jul 23, 2013 3:33 PM	
76		odd existing plots for 2to4 new builds
77	Jul 23, 2013 3:20 PM	•
78		derelict buildings or buildings requiring renovation
79	Jul 23, 2013 1:36 PM	
80	-	insufficient infrastructure
81		no more housing required
82		affordable housing not inflated prices
83	-	no more housing required
84		gentrification of industrial sites as oposed to green
85	Jul 23, 2013 12:09 PM	Other areas of leeds
86	Jul 23, 2013 12:07 PM	no more housing
87		by new proposed railway station on apperley lane to
88		only single builds where necessary
89	Jul 23, 2013 11:20 AM	where ever appropriate
90	Jul 23, 2013 11:18 AM	no sites at all
91	Jul 23, 2013 11:14 AM	
92	Jul 23, 2013 11:09 AM	no more housing
93		on edge but do not forget this is country side, do no
94		only minimal development due to traffic issues
95	Jul 23, 2013 10:20 AM	
96	Jul 23, 2013 10:14 AM	
97		No more building in rawdon
98	Jul 23, 2013 9:22 AM	
99		inner city brownfield sites
100	Jul 23, 2013 8:53 AM	
101		sites should be small and not contribute to further c
102	-	where ever brownfield sites exist
103	Jul 22, 2013 3:04 PM	
104	-	I don't think any more houses need to be built
105	Jul 22, 2013 2:49 PM	
106	Jul 22, 2013 2:42 PM	
107	Jul 22, 2013 2:34 PM	
108	-	not required unless more roads built
109	Jul 22, 2013 2:27 PM	
110	Jul 22, 2013 2:18 PM	
111		No Housing, Rawdon is a village
112		there is inadequate infrastructure for any large deve
113		if the 2 houses allowed per plot/site are to be built the
114		see Q1 - I am not convinced that Rawdon needs ne
115	•	no houses should be built
116		No sites suitable in Rawdon
117		brownfield sites such as the old factory on green lar
118	Jul 22, 2013 12:33 PM	
119		none required, it needs to keep its character
120		There are industrial areas in Yeadon/Rawdon borde
121	Jul 22, 2013 12:27 PM	building on each of 3, 6 and 7 will have a significant

122	Jul 22, 2013 12:22 PM only on derelict brownfield sites and only if it does r
123	Jul 22, 2013 12:15 PM probably none but if any then small
124	Jul 22, 2013 12:13 PM there is no need for further housing in rawdon
125	Jul 22, 2013 12:12 PM Rawdon doesnt need more housing
126	Jul 22, 2013 12:07 PM where it wont add to traffic congestion
127	Jul 22, 2013 12:02 PM to match existing
128	Jul 22, 2013 12:00 PM Housing should be built on small sites blending in w
129	Jul 22, 2013 11:59 AM Rawdon is sufficently built up as it is. It already mer
130	Jul 22, 2013 11:55 AM Use brownfield in any location rather than greenfiel
131	Jul 22, 2013 11:52 AM needs no further housing
132	Jul 22, 2013 11:49 AM none
133	Jul 22, 2013 11:35 AM nowhere in Rawdon
134	Jul 22, 2013 11:33 AM no where
135	Jul 22, 2013 11:19 AM Develop inner city areas Kirkstall Forge Road for st
136	Jul 22, 2013 11:15 AM No more houses should be built on any sites in Rav
137	Jul 22, 2013 11:11 AM Infrastructure, esp the road network in and around F
138	Jul 22, 2013 11:08 AM None Required
139	Jul 22, 2013 11:02 AM None
140	Jul 22, 2013 10:58 AM Not in Rawdon - facilities, transport etc already tota
141	Jul 22, 2013 10:57 AM see above
142	Jul 22, 2013 10:53 AM don't know
143	Jul 22, 2013 10:48 AM no where
144	Jul 22, 2013 10:43 AM build where new sites are visible from existing public
145	Jul 22, 2013 10:37 AM no where
146	Jul 22, 2013 10:34 AM outside Rawdon/roads/schools cannot cope
147	Jul 22, 2013 10:32 AM no locations
148	Jul 22, 2013 10:30 AM none
149	Jul 22, 2013 10:26 AM Potential developments are site specific
150	Jul 22, 2013 10:23 AM No more houses
151	Jul 22, 2013 10:14 AM no new housing needed
152	Jul 22, 2013 10:04 AM Development may be considered carefully on sites
153	Jul 22, 2013 10:02 AM only areas where it is small
154	Jul 22, 2013 9:56 AM wherever there are brownfield sites
155	Jul 22, 2013 9:52 AM No where
156	Jul 22, 2013 9:47 AM none in Rawdon - schools, surgery etc are a finite re
157	Jul 22, 2013 9:39 AM Nowhere really within Rawdon is suitable
158	Jul 22, 2013 9:36 AM Sites nowhere near Rawdon, keep building on Guie
159	Jul 22, 2013 9:31 AM we need to avoid Rawdon becoming a town with Ye
160	Jul 22, 2013 9:15 AM Use more suitable sites to improve other area's of le
161	Jul 22, 2013 8:15 AM I think we have sufficient housing
162	Jul 22, 2013 8:03 AM if the correct infrastructure is not in place, quality of
163	Jul 22, 2013 7:55 AM infrastructure unsuitable, great loss of natural beaut
164	Jul 22, 2013 7:51 AM not in rawdon, cannot cope with influx of people
165	Jul 19, 2013 2:25 PM nowhere in rawdon
166	Jul 19, 2013 1:50 PM Rawdon needs no further housing
167	Jul 19, 2013 1:47 PM Rawdon over populated already
168	Jul 19, 2013 1:29 PM Rawdon needs no MORE housing, local amenities
169	Jul 18, 2013 4:10 PM Rawdon is part of Aireborough and is already built u
170	Jul 18, 2013 3:56 PM nowhere in Rawdon
171	Jul 18, 2013 3:49 PM in places where extra traffic would not be forced on
172	Jul 18, 2013 3:36 PM nowhere
173	Jul 18, 2013 11:07 AM none there are developments proposed all over nor
174	Jul 12, 2013 8:40 AM inner city/ inner suburbs to avoid commuter traffic
175	Jul 11, 2013 9:45 AM outside rawdon - kirkstall site not developed where
176	Jul 11, 2013 9:08 AM 100's of houses to be built off Calvery Lane, horsfor
177	Jul 9, 2013 4:48 PM Silly question!

178	Jul 2, 2013 7:18 PM G	Guiseley and Menston
179	Jul 2, 2013 3:15 PM I	do not think there should be any more housing bui
180	Jun 27, 2013 10:32 AM C	Only on brownfield redevelopment sites
181	Jun 23, 2013 8:18 PM A	All on the plan except no.2 Rawdon billing

#### 6. If housing is to be built, what is your view on the nature of the buildings?

Answer Options	Response Percent	Response Count
Traditional materials should be used	53.8%	235
Modern materials should be used	2.7%	12
A mix of traditional and modern	26.8%	117
Another statement (please write below)	16.7%	73
Another statement		103
	answered question	437
	skipped question	49

Number	Response Date		Another Categories
	1	Jul 25, 2013 6:53 Pl	I the external appearances of the buildings should be
:	2	Jul 25, 2013 5:55 Pl	W well designed housing - whether modern or tradition
;	3	Jul 25, 2013 5:49 Pl	the materials should blend in with the immediate vic
	4	Jul 25, 2013 5:41 Pl	none
1	5	Jul 25, 2013 5:35 Pl	A as far as possible to harmonise with nearby building
	6	Jul 25, 2013 4:56 Pl	none should be built of any design
	7	Jul 25, 2013 3:45 Pl	A appropriate to area and sypathetic to views
	8	Jul 25, 2013 3:39 Pl	I traditional depending on what modern is
	9		possibly modern materials but fitting in with the surr
1(	0	Jul 25, 2013 2:58 Pl	M materials in keeping with area
1		Jul 25, 2013 2:56 Pl	
1:		-	or materials appropriate to surroundings
1;		-	Rawdon is an old village and should remain traditio
14			I in keeping with surrounding properties
1		Jul 25, 2013 9:22 Al	
1(			whatever is in keeping with houses around the plot
1			l either so long as not on fresh unspoilt farm land
18			I in keeping with housing in area
19		Jul 24, 2013 1:30 Pl	
20			I in keeping with area
2			no more houses needed
22			I in keeping with neighbouring properties
23		Jul 24, 2013 1:01 Pl	
24			A as long as they do the job intended
2		Jul 24, 2013 1:00 Pl	
20			I no more houses needed
2		lul 24, 2013 12:51 Pl	
2		-	<b>M</b> sustainable, eco friendly, energy efficient
29			I in keeping with area
30			I in keeping with area
3			I in keeping with surroundings
3:		lul 24, 2013 12:19 Pl	
3			Houses should be built with traditional materials bu
34			I enough homes to meet demand
3			No more housing estates to be built. Renovate emp
30		iui 24, 2013 10:38 Al	don't believe new houses should be built

	7 Jul 24, 2013 10		
3	8 Jul 24, 2013 10	):27 AM	None
3	9 Jul 24, 2013 10	):04 AM	energy efficient/passive house standard
4	0 Jul 24, 2013 9	9:46 AM	in keeping with surrounding
4	1 Jul 24, 2013 9	):04 AM	Newly built housing should be built to avoid damagi
4	2 Jul 23, 2013 3	3:20 PM	as appropriate
4			in keeping with surroundings
			sympathetic to environment
			in keeping with the area
			no more housing required
	•		no more housing
			only energy efficient housing should be built to prot
			in keeping with the area
			depends on site
	1 Jul 23, 2013 11		
	-		not an eyesore
			in keeping with area, traditional and of good quality
			no further housing
5	5 Jul 23, 2013 8	3:59 AM	Rawdon is an old village and this should be retained
5	6 Jul 22, 2013 2	2:51 PM	I don't think any more houses should be built
5	7 Jul 22, 2013 2	2:49 PM	none
5	8 Jul 22, 2013 2	2:41 PM	materials that match the existing adjacent buildings
5	9 Jul 22, 2013 2	2:34 PM	no more building
	0 Jul 22, 2013 2		5
	1 Jul 22, 2013 1		•
			similar to what already exists
			In keeping within buildings which in Rawdon are an
			no house should be built
			there is no need for further housing in rawdon
			to match existing
			Modern materials should be used with the environm
			Rawdon is sufficently built up as it is. It already mer
			rawdon is big enough
	0 Jul 22, 2013 11		
			No more houses should be built on any sites in Rav
			Infrastructure, esp the road network in and around F
7	3 Jul 22, 2013 11	1:08 AM	according to location
7	4 Jul 22, 2013 11	MA 80:1	None Required
7	5 Jul 22, 2013 11	1:02 AM	None
7	6 Jul 22, 2013 11	1:01 AM	the aim should be sustainability and lowest carbon
	-		Do not build any
	8 Jul 22, 2013 10		•
	9 Jul 22, 2013 10		•
	•		exterior walls and architectural style blend in with a
	-		Rawdon needs to be kept traditional
	2 Jul 22, 2013 10		•
	•		Material choice should be dictated by local building
	-		, , ,
			Materials should blend with local properties
			No more houses
			no new housing needed
			in keeping with the local area
			sympathetic to any area surrounding
			No building. Keelham Drive is a dreadful carbunkle
9	0 Jul 22, 2013 §	9:22 AM	matterials appropriate to the site/local area
9	1 Jul 22, 2013 9	9:15 AM	Rawdon needs no housing
9	2 Jul 22, 2013 8	B:15 AM	no other housing required

93	Jul 22, 2013 7:51 AM	no houses should be built
94	Jul 19, 2013 2:25 PM	na
95	Jul 19, 2013 1:53 PM	Any materials 'in keeping' but should be eco-friendly
96	Jul 19, 2013 1:50 PM	Rawdon needs no further housing
97	Jul 18, 2013 3:56 PM	MUD - when it rains it washes away
98	Jul 18, 2013 3:49 PM	No high rise
99	Jul 18, 2013 12:00 PM	Rawdon is a traditional hamlet and this should be m
100	Jul 18, 2013 11:07 AM	None should be built
101	Jul 11, 2013 9:39 AM	to suit the situation of the site and surrounding builc
102	Jul 9, 2013 4:48 PM	Stone and slate are preferable to brick and tile
103	Jul 2, 2013 3:15 PM	It would depend on the nature of the area. But in ge

# 7. If housing is to be built what, if any, prerequisites should be imposed? Please write your top three priorities ( for example " more bus stops are needed")

Answer Options	Response Percent	Response Count
1.	100.0%	396
2.	86.6%	343
3.	66.4%	263
	answered question	396
	skipped question	90

Nhumber	Deserves Date		1 Ostanastas	0
Number	Response Date	UL 25 2012 7:09 DM	1. Categories	2.
	1	-	ensure no additional impact on al	
	2	Jul 25, 2013 7:05 PM		maintain a "greer
	3	Jul 25, 2013 7:02 PM		better public tran
	4	Jul 25, 2013 6:58 PM		more schools
	5	-	all roads should be improved	more schools
	6		making sure there are adequate e	
	7	-	extention to schools/ nurseries/ p	
	8	Jul 25, 2013 6:29 PM	· ·	adequate provisi
	9	-	where sited any numbers	style
	10	-	more schools / expansion	
	11	-	new roads - and there is no where	•
	12		transport infrastructure is very imp	
	13	-	materials should blend with house	
	14	-	horsforth roundabout needs sortir	, ,
	15		near to major transport routes (inc	-
	16	-	infrastructure - the a65 & a658 are	
	17	-	road improvements - especially h	
	18		more off street parking to avoid da	
	19		significant development in infrast	
	20	-	investment in road and rail links	schools
	21	Jul 25, 2013 3:43 PM		adequate medica
	22	•	improve road systems	school facilities
	23	•	not just bus stops but more buses	•
	24	•	provision for traffic increase is est	•
	25	Jul 25, 2013 3:03 PM	improvement to local traffic junction	copen up rail stati
	26	Jul 25, 2013 2:59 PM	more and better transport system	srail links vital
1	27	Jul 25, 2013 2:57 PM	better roads for cars	better public tran
1	28	Jul 25, 2013 2:51 PM	close to a65 or ring road	brownfield only
2	29	Jul 25, 2013 2:46 PM	The local school should be expan	alternative to car
	30	Jul 25, 2013 2:17 PM	the contractors should adhere to	J
:	31	Jul 25, 2013 1:41 PM	sports fields	childrens playgrc
	32	Jul 25, 2013 12:57 PM	more school places	more doctors sur

	33	Jul 25, 2013 12:50 PM	infrastrure - schools	infrastrure - tran:
	34	-	traffic management should be revi	links between bu
	35		· · · ·	speed restriction:
	36		create a train station near riversid	-
	37		improved traffic management (esp	
	38	Jul 25, 2013 10:40 AM	increase local road capacity + sto	more b paid fopr
	39	Jul 25, 2013 9:51 AM	enough school places to accomod	increase in bus s
4	40	Jul 25, 2013 9:50 AM	to look at the roads backlog of traf	better bus service
4	41	Jul 25, 2013 9:34 AM	do something about horsforth rour	build more schoc
4	42	Jul 25, 2013 9:29 AM	transport infrastructure improvement	ents desperately r
4	43	Jul 25, 2013 9:28 AM	park and ride	improved rail ser
4	14	Jul 25, 2013 9:26 AM	availability of adjacent and regular	suitability for olde
4	45	Jul 25, 2013 9:22 AM	see above	-
4	46	Jul 25, 2013 9:22 AM	more roads	better access
4	47	Jul 25, 2013 9:20 AM	bus stop	litter bins
	48	Jul 25, 2013 9:14 AM	public transport including cycle wa	traffic should be I
	49	Jul 25, 2013 9:09 AM		railway station
ļ	50		-	bypass to built ro
	51		street not used for through fare	circular bus route
	52		space in local schools	space in local do
	53		see answer to q1, road/routes to le	•
	54	Jul 24, 2013 2:44 PM	• *	resident permits
	55		the railway line to be closed at Ap	
	56		mustn't affect the already far too b	
	57		greenfield sites should be protected	
	58	Jul 24, 2013 2:07 PM	•	reduce on street
	59		development of community assets	
	50			rail link to airport
	50			stop public trans
	52		roads need to be improved	additional school
	52 53		public services buses trains good	
	50 64	Jul 24, 2013 1:36 PM		dont over popula
	54 65		school places already oversubscri	
	50 56		enforced traffic calming	enforced on stree
	50 67	Jul 24, 2013 1:32 PM		transport provisic
	58	-	road improvements to enhance tra	
	50 59		traffic calming/ bumps etc	houses to mainta
	70		improve road systems	school facilities
	71	-	more public transport routes plan	
	72	-	improve road systems	off road car parki
	73	-	better bus and rail links	park and ride to L
	74	Jul 24, 2013 1:22 PM		roads
	75	Jul 24, 2013 1:21 PM		10000
	76	-	eco-friendly - rainwater saving cer	solar nanels
	77	-	the current infrastructure is fit for p	-
	78	Jul 24, 2013 1:16 PM	-	school facilities
	79	•	more small utility shops - could we	
	30	Jul 24, 2013 1:15 PM		Improve public tr
	31		Environmental Impact Assessmer	
	32	Jul 24, 2013 1:13 PM	-	doctors/dentists
	33	Jul 24, 2013 1:13 PM		doctors/dentists
	33 34	Jul 24, 2013 1:11 PM		more doctors
	34 35	Jul 24, 2013 1:10 PM		more traffic islan
	36		less congested roads, not more	better public tran
	30 37		public transport improvements	school facilities
	38		reduce traffic congestion on A65 a	
	00	JUI 24, 2013 1.00 PM	reduce trainc congestion on A05 a	Increase School ?

89	Jul 24, 2013 1:07 PM		schools
90		more public transport	road improvemer
91	Jul 24, 2013 1:04 PM	no 3 story monstrosities	tree planting
92	Jul 24, 2013 1:03 PM	better access to schools and into	Leeds
93	Jul 24, 2013 1:03 PM	good road surfaces and pavemen	good parking witl
94	Jul 24, 2013 1:02 PM	schools	Improve public tr
95	•	infrastructure improvements	no airport expans
96	Jul 24, 2013 12:57 PM	· ·	
97	Jul 24, 2013 12:56 PM		schools full
98	Jul 24, 2013 12:55 PM		better road maint
99		traffic control and crossings	canada road alre
100		infrastructure improvements	doctors/dentists
100		· ·	
		consider road traffic congestion	
102	Jul 24, 2013 12:52 PM		doctors/dentists
103	Jul 24, 2013 12:51 PM		
104	Jul 24, 2013 12:51 PM		_
105	Jul 24, 2013 12:49 PM	•	supermarket
106	Jul 24, 2013 12:47 PM	·	school facilities
107		stop canada road being used as r	
108		traffic- comuting is already at max	off road car parki
109		infrastructure improvements	
110		traffic- comuting is already at max	• •
111	Jul 24, 2013 12:33 PM		doctors/dentists
112	Jul 24, 2013 12:31 PM		
113	Jul 24, 2013 12:29 PM	improve road systems	train station
114	Jul 24, 2013 12:28 PM	preserve village character	careful considera
115	Jul 24, 2013 12:25 PM	schools	doctors/dentists
116	Jul 24, 2013 12:23 PM		Bus services
117	Jul 24, 2013 12:17 PM	improve road systems	school facilities
118	Jul 24, 2013 12:15 PM	car parking	protect creamato
119	Jul 24, 2013 11:09 AM	Public transport infrastructure imp	orovement
120	Jul 24, 2013 11:06 AM	Improvements to traffic flow espec	Rail link to Leeds
121	Jul 24, 2013 10:57 AM	yellow lines on corners at junction	s i.e. High Street/
122	Jul 24, 2013 10:54 AM	Schools need to be enlarged to ad	water mains impl
123	Jul 24, 2013 10:46 AM	better road/transport network	improve traffic cc
124	Jul 24, 2013 10:44 AM	no development	
125	Jul 24, 2013 10:44 AM	n/a	
126	Jul 24, 2013 10:42 AM	improve road systems	Improve public tra
127	Jul 24, 2013 10:40 AM	more bus stops	
128	Jul 24, 2013 10:39 AM	better road infrastructure	
129	Jul 24, 2013 10:38 AM		
130	-	car parking facilties needed	traffic restrictions
131		decent road for the extra traffic it v	buses
132		more schools needed	more medical clir
133			
134			chemist & small :
	Jul 24, 2013 10:28 AM	roads and infrastructure needs att	
135	Jul 24, 2013 10:28 AM Jul 24, 2013 10:25 AM	roads and infrastructure needs att more schools needed (infant, juni	more doctors sur
135 136	Jul 24, 2013 10:28 AM Jul 24, 2013 10:25 AM Jul 24, 2013 10:22 AM	roads and infrastructure needs att more schools needed (infant, junio schools	more doctors sur surgeries
136	Jul 24, 2013 10:28 AM Jul 24, 2013 10:25 AM Jul 24, 2013 10:22 AM Jul 24, 2013 10:10 AM	roads and infrastructure needs att more schools needed (infant, junio schools Community building	more doctors sur surgeries land for people to
136 137	Jul 24, 2013 10:28 AM Jul 24, 2013 10:25 AM Jul 24, 2013 10:22 AM Jul 24, 2013 10:10 AM Jul 24, 2013 10:07 AM	roads and infrastructure needs att more schools needed (infant, junio schools Community building increased carparking at schools	more doctors sur surgeries land for people to A65 needs updat
136 137 138	Jul 24, 2013 10:28 AM Jul 24, 2013 10:25 AM Jul 24, 2013 10:22 AM Jul 24, 2013 10:10 AM Jul 24, 2013 10:07 AM Jul 24, 2013 10:04 AM	roads and infrastructure needs att more schools needed (infant, junio schools Community building increased carparking at schools more school places	more doctors sur surgeries land for people to A65 needs updat more doctors fac
136 137 138 139	Jul 24, 2013 10:28 AM Jul 24, 2013 10:25 AM Jul 24, 2013 10:22 AM Jul 24, 2013 10:10 AM Jul 24, 2013 10:07 AM Jul 24, 2013 10:04 AM Jul 24, 2013 10:02 AM	roads and infrastructure needs att more schools needed (infant, junio schools Community building increased carparking at schools more school places Rawdon cannot cope with any add	a more doctors sur surgeries land for people to A65 needs updat more doctors fac ditional traffic. Roa
136 137 138 139 140	Jul 24, 2013 10:28 AM Jul 24, 2013 10:25 AM Jul 24, 2013 10:22 AM Jul 24, 2013 10:10 AM Jul 24, 2013 10:07 AM Jul 24, 2013 10:04 AM Jul 24, 2013 10:02 AM Jul 24, 2013 10:01 AM	roads and infrastructure needs att more schools needed (infant, junit schools Community building increased carparking at schools more school places Rawdon cannot cope with any add gardens not just parking	a more doctors sur surgeries land for people to A65 needs updat more doctors fac ditional traffic. Roa 3/4 story building
136 137 138 139 140 141	Jul 24, 2013 10:28 AM Jul 24, 2013 10:25 AM Jul 24, 2013 10:22 AM Jul 24, 2013 10:10 AM Jul 24, 2013 10:07 AM Jul 24, 2013 10:04 AM Jul 24, 2013 10:02 AM Jul 24, 2013 10:01 AM Jul 24, 2013 9:56 AM	roads and infrastructure needs att more schools needed (infant, junio schools Community building increased carparking at schools more school places Rawdon cannot cope with any add gardens not just parking more schools are needed	a more doctors sur surgeries land for people to A65 needs updat more doctors fac ditional traffic. Roa 3/4 story building more doctors/der
136 137 138 139 140 141 142	Jul 24, 2013 10:28 AM Jul 24, 2013 10:25 AM Jul 24, 2013 10:22 AM Jul 24, 2013 10:10 AM Jul 24, 2013 10:07 AM Jul 24, 2013 10:04 AM Jul 24, 2013 10:02 AM Jul 24, 2013 10:01 AM Jul 24, 2013 9:56 AM Jul 24, 2013 9:53 AM	roads and infrastructure needs att more schools needed (infant, junit schools Community building increased carparking at schools more school places Rawdon cannot cope with any add gardens not just parking more schools are needed adequate drainage facilities	a more doctors sur surgeries land for people to A65 needs updat more doctors fac ditional traffic. Roa 3/4 story building more doctors/der adequate transpo
136 137 138 139 140 141	Jul 24, 2013 10:28 AM Jul 24, 2013 10:25 AM Jul 24, 2013 10:22 AM Jul 24, 2013 10:10 AM Jul 24, 2013 10:07 AM Jul 24, 2013 10:04 AM Jul 24, 2013 10:02 AM Jul 24, 2013 10:01 AM Jul 24, 2013 9:56 AM Jul 24, 2013 9:53 AM Jul 24, 2013 9:51 AM	roads and infrastructure needs att more schools needed (infant, junio schools Community building increased carparking at schools more school places Rawdon cannot cope with any add gardens not just parking more schools are needed	a more doctors sur surgeries land for people to A65 needs updat more doctors fac ditional traffic. Roa 3/4 story building more doctors/der

145			limit impact on ov
146		. ,	school facilities
147			off road car parki
148		complete change of attitude by LC	
149		assessment on enviroment and in	•
150		. ,	off road car parki
151		Traffic management Highways/roa	
152		improve road systems	Bus services
153			loss of beautiful (
154	Jul 24, 2013 9:1		Easy access
155		Improved roads A65 cannot take r	•
156		More school places	More medical fac
157			Allp proposed bu
158			impact on traffic 1
159		improve road systems	Bus services
160			shops
161	Jul 23, 2013 3:3		no large develop
162		small plots where it is unobtrusive	
163			should not add to
164 165		keep with character of area	should not add to
		improve road systems	school facilities
166 167	Jul 23, 2013 1:3		roads
	Jul 23, 2013 1:2		infrastructure
168 169		improve road systems	park and ride
170			utilities
170		improve road systems	school facilities school facilities
172		, ,	
172	Jul 23, 2013 12:2	a bypass built to relieve apperly la	
173	-	doesnt merge with surrounding vil	impact on traffic 1
175			existing comercia
176			school facilities
177	Jul 23, 2013 12:0		energy efficient
178	•	in line with area, single/small build	•,
179	Jul 23, 2013 11:1		green spaces
180	Jul 23, 2013 11:1		roads
181		deal with existing traffic issues	roads
182	Jul 23, 2013 11:1	-	doctors/dentists
183	Jul 23, 2013 11:0		Bus services
184	Jul 23, 2013 11:0		green space with
185		improve road systems	schools
186		a65 improvements	better access to a
187		entry level housing so locals can s	
188		, ,	doctors/dentists
189			HGV ban on Lay
190	-	traffic- comuting is already at max	
191	Jul 23, 2013 10:2		doctors/dentists
192	•	parking for existing and new housi	
193		a 65 inadequate, moer houses wo	-
194	Jul 23, 2013 10:1	-	no change to pla
195			school facilities
196		extention and improvement of sch	
197		rawdon cannot support further hou	
198		road improvements	affordable and gr
199		A65 horsforth roundabout upgrade	
200			not on A65/Gree
	,_,	 	

201	Jul 2	3, 20	13	9:05	AM	sufficient natural landscaping (ima	ginative planting:
202				9:03			playing area for k
203	Jul 2	3, 20	13	9:00	AM	local facilities and infrastructure	parking
204						extra houses = more cars so cons	family hiuses fore
205	Jul 2	3, 20	13	8:53	AM	safe road crossings	residents only pa
206	Jul 2	3, 20	13	8:49	AM	MAJOR IMPROVEMENTS TO HIG	more schhols
207	Jul 2	3, 20	13	8:49	AM	more school places	increased bus se
208	Jul 2	3, 20	13	8:48	AM	more schools built	more facilities for
209	Jul 2	3, 20	13	8:48	AM	avoid further road congestion	meet needs of pr
210						developer should contribute FULL	developer should
211						better public transport before new	-
212						no devlopement on greenbelt land	
213						a65 improvements	playing area for k
214						improve road systems	policing
215						Decreased speed limits	more bus stops,
216		-				improve road systems	school facilities
217						better roads	more shops/facili
218						bus stops	schools, nurserie
219						improve road systems	school facilities
220		-					transport
221		-				improve road systems	parking
222		-				traffic lights at horsforth roundabo	
223						schools	doctors and dent
223		-					
		-				1 5	trees
225						roads, schools & services should	be adequate
226		-				off street parking	hinh malle de la
227		-					high quality desig
228							extra doctors
229						traffic calming on "rat runs" like Ov	
230		-					school facilities
231						. ,	repair existing ro
232						improved road infrastructure, espe	-
233						increased funding for local school	-
234		-				health services	school facilities
235		•				more infrastructure with new hous	0
236						new ring road	extra roads over
237						better traffic management	
238						bus services	adequate parkinç
239		•				not near A65	not spoiling the s
240						schools	roads
241		•				schools	roads
242		-				infrastructure improvements	Improve public tr
243						recreational facilities (i.e. swings,	,
244						public transport improvements	park and ride
245	Jul 2	2, 20	13	2:20	PΜ	more local amenities - doctors/der	more community
246		-				off street parking	
247	Jul 2	2, 20	13	2:17	PΜ	improve road systems	off road car parki
248	Jul 2	2, 20	13	2:07	PΜ	improve road systems	train station
249	Jul 2	2, 20	13	2:04	PM	public transport improvements	roads
250	Jul 2	2, 20	13	2:02	PM	improve road systems	doctors/dentists
251	Jul 2	2, 20	13	2:00	PM	schools	doctors/dentists
252	Jul 2	2, 20	13	1:11	PM	in style with surrounding housing	infrastructure - rc
253	Jul 2	2, 20	13	1:07	PM	bus stops	GP & dentist
254						Better parking areas - instead of tr	Bus lane isonly to
255						Road improvements and public tra	
256						parking spaces for cars and bikes	
							0

257					bear in mind crematorium traffic -	adequacy of bus
258						geographical loca
259					•	better transport li
260					-	proper parking fa
261						Roads improved
262					more school and parkland play are	
263					Drainage - can the existing system	
264					a better bus service to link town st	
265	-					new roads there
266						roads
267					much imparoved traffic management	
268					•	school places
269					traffic must be able to flow freely,	
270	-					more bus service
271	-				local services not be over strained	
272					0	school facilities
273					-	Expansion of sch
274						upgrade of existi
275					1 2	needf more servi
276					some high quality assisted living a	
277	-					nearer rail netwo
278					-	no loss of green
279	-					convienient healt
280					new and better roads, traffic calmi	
281	-					parking on new h
282					suitability of existing roads and jur	
283					•	More local shops
284						consider teh built
285					a bypass built to relieve apperly la	A65 widened and
286	-				access to main roads	
287					Traffic on A65 and A59 and toward	-
288	-				, ,	taffic is controlled
289					improve existing facilities	raada
290 291					<b>U</b>	roads
292	-					no on street park
292					deal with existing traffic issues access roads to main roads need	how will the ring
293						schooling consid
295						accident &
296					i am against any housing develop	
297					the road intrastructure is complete	
298					Yeadon Railway Station needs to	
299					plans must be in place to deal with	-
300						More schools
301						small new shops
302					5	leisure facilities
303						more doctors
304						shops
305					No more houses should be built or	•
306					Infrastructure, esp the road networ	
307					-	linit on height of l
308					If building takes place on Cragg W	•
309					improved roads - stop congestion	
310					improved (very much so) bus serv	-
311					infrastructure will support more hc	-
312					within easy reach of public transport	
~ . =		2010	11.04	7 (14)	main easy reach of public transpo	

	13	Jul 22, 2013 11:03			
	14			improve transport links and roads	consider where c
	15	Jul 22, 2013 10:59		-	
	16			<b>o</b> 1	not too much traf
	17			schools for children (in the future)	
	18			traffic- comuting is already at max	
	19			improved traffic management as r	
	20				adequate parkinç
	21			more schools and doctors as and	
	22	Jul 22, 2013 10:35		•	another bus route
	23	•		0	not affordable ho
32	24	Jul 22, 2013 10:34	AM	more school places	more doctors
32	25	Jul 22, 2013 10:29	AM	Environmental issue BREEAM/Su	Improvement of I
32	26			, , ,	circular bus servi
32	27	Jul 22, 2013 10:28	AM	Park and ride to make commuters	increased parking
32	28	Jul 22, 2013 10:25	AM	more bus stops	1 mini supermark
32	29	Jul 22, 2013 10:23	AM	Leave Rawdon alone	No more houses
3	30	Jul 22, 2013 10:21	AM	local facilities and infrastructure	
3	31	Jul 22, 2013 10:20	AM	more shops	better roads
3	32	Jul 22, 2013 10:20	AM	Traffic control without need for spe	any new site sho
3	33	Jul 22, 2013 10:18	AM	Doctors	Schools
3	34	Jul 22, 2013 10:16	AM	Schools	Better road struct
3	35	Jul 22, 2013 10:15	AM	maintain parks and the billing	better public tran
3	36	Jul 22, 2013 10:13	AM	more school provision	better transport in
	37			improve public transport links as t	-
	38				train station
	39			access roads to the main artery na	amely A65
	40			-	adequate dental/
	41	Jul 22, 2013 9:53		-	more police patro
	42				Traffic Calming
	43			traffic regulations, speed bumps li	•
	14			no building - the roads (new roads	-
	45			Traffic - not to overwhelm already	-
	46	Jul 22, 2013 9:36			Improve A65 part
	47			car parking facilities	
	48			improve road systems	
	49	Jul 22, 2013 9:29			doctors/dentists
	50	-		schoo places should be sufficient	
	51			Communal Parking	Padestrian cross
	52			consultation with residents	
	53				infrastrcture of sc
	50	-		the almost grid-locked A65 must b	
	55			few priorities, as any building raw	
	56	Jul 22, 2013 7:53			more shops
	57	-		Roads need adding	schools, doctors
	58	Jul 22, 2013 7:43		0	3010013, 0001013
	59	Jul 22, 2013 7:45			schools
	50 60			improve layton road, traffic is alrea	
	50 61	Jul 19, 2013 2:37			more lighting on
	52	Jul 19, 2013 2:29			car parking
	52 53			no houses: no more services	
	55 64	Jul 19, 2013 2:25			shops
	65				rawdon needs m
	55 56			Rawdon needs no further housing	
	50 67			Each house/flat should have off st	All dwellings mus
	57 58			adequate new road access put in	-
3		Jul 13, 2013 1.40	L, IAI	adequate new road access put in	higher hanne rigi

369	Jul 19, 2013 1:31 PM	public transport improvements	ASSESSMENT (
370	Jul 18, 2013 4:14 PM	first time buyer housing	adequate parkinç
371	Jul 18, 2013 4:08 PM	substantial developer contribution	substantial devel
372	Jul 18, 2013 3:57 PM	not applicable to Rawdon	
373	Jul 18, 2013 3:53 PM	new roads	schools
374	Jul 18, 2013 3:51 PM	good traffic access with public tras	maintenance of c
375	Jul 18, 2013 3:46 PM	additional school places will be ne	public transport r
376	Jul 18, 2013 3:37 PM	No housing - no room for more an	or traffic
377	Jul 18, 2013 12:05 PM	Not on Green Belt or Green Field	The infrastructure
378	Jul 18, 2013 11:08 AM	school spaces	development of r
379	Jul 12, 2013 11:55 AM	Public transport issues need resol	social infrastruct
380	Jul 12, 2013 8:41 AM	a stratergy to deal with the excess	sive traffic on all R
381	Jul 12, 2013 8:37 AM	Safe Access Roads	Childrens play ar
382	Jul 11, 2013 9:47 AM	better roads and traffic lights	additional school
383	Jul 11, 2013 9:40 AM	that the a65 can cope with yet mo	that local schools
384	Jul 11, 2013 8:54 AM	mature trees and ponds to be prot	ected
385	Jul 10, 2013 2:24 PM	Major improvements to highways	More school plac
386	Jul 9, 2013 8:39 PM	Green Belt should be protected at	Local infrastructu
387	Jul 9, 2013 4:50 PM	Adequate safe road access	Sufficient parking
388	Jul 8, 2013 8:49 PM	Due to A65 congestion, possibly a	Improved local fa
389	Jul 2, 2013 7:20 PM	Roads need to be built and the A6	Schools and loca
390	Jul 2, 2013 3:16 PM	More extensive road and rail netw	Not to be built on
391	Jun 27, 2013 10:44 AM	Only use brownfield sites	Do not impose or
392	Jun 27, 2013 7:30 AM	Infrastructure should be there	Relevant design
393	Jun 26, 2013 12:28 PM	prefer brownfield sites to be built of	traffic congestion
394	Jun 23, 2013 8:34 PM	Better public transport links	Improve recreation
395	Jun 23, 2013 8:21 PM	Provide Rawdon with a decent for	Developers to im
396	Jun 22, 2013 8:37 PM	use of existing build sites	only use large plo

# 8. Are there any sites in Rawdon that should be protected from all development?

Answer Options	Response Count
	441
answered question	441
skipped question	45

Number	Response Date		Response Text	Categories	Billing
1	Jul	25, 2013 7:08 PM	l greenfields		
2	Jul	25, 2013 7:05 PN	rawdon billing		х
3	Jul	25, 2013 7:02 PN	l all sites shown o	on map	
4	Jul	25, 2013 6:58 PN	I the billing and al	I other greenfield	х
5	Jul	25, 2013 6:55 PN	all greenbelt lan	d, greenfield also	if at all possible.
6	Jul	25, 2013 6:50 PN	I the whole billing	and surrounding	х
7	Jul	25, 2013 6:43 PN	I the billing		х
8	Jul	25, 2013 6:29 PN	l littlemoor, all gre	enfield sites, mic	l x
9	Jul	25, 2013 6:24 PN	l greenfield		
10	Jul	25, 2013 6:09 PN	l all greenbelt / gr	eenfield. any area	a which would tak
11	Jul	25, 2013 6:06 PN	I the billing - a vita	al green space be	X
12	Jul	25, 2013 5:57 PN	I the billing		х
13	Jul	25, 2013 5:51 PN	l all greenfield lar	nd	
14	Jul	25, 2013 5:45 PN	I I think that the w	hole area has ha	d as much develo
15	Jul	25, 2013 5:40 PN	I the billing and a	djoining areaa loo	x
16	Jul	25, 2013 4:57 PN	l all		

17	Jul 25, 2013 4:54 PM	-
18	-	THE BILLING & RAWDON CARR x
19	Jul 25, 2013 4:45 PM	Yes - billing/ Cragg wood/ micklefix
20	Jul 25, 2013 3:46 PM	yes area around billing, the green: x
21	Jul 25, 2013 3:43 PM	all red areas around the billing. larx
22	Jul 25, 2013 3:39 PM	billinggreenbeltallotments spaces x
23	Jul 25, 2013 3:30 PM	all green belt and billing x
24	Jul 25, 2013 3:23 PM	yes all green sites
25	Jul 25, 2013 3:09 PM	Woodlands drive should absolutley considered for p
26	Jul 25, 2013 3:03 PM	yes, batter lane, rawdon billing, la x
27		yes sites 1,2,3,6,7 and 9 these are x
28	Jul 25, 2013 2:57 PM	
29		Rawdon billing, an area of outstar x
30		Rawdon BillingFields and footpath x
31		Yes I feel strongly that the billing sx
32	Jul 25, 2013 1:41 PM	
33		Yes definately - green belt and green field sites sho
34	Jul 25, 2013 12:50 PM	
35		the billing and areas 6 7 7 marked x
36	Jul 25, 2013 12:03 PM	5
37	Jul 25, 2013 12:00 PM	•
38	-	Little London already heavily devex
39	-	Rawdon Billing and cold harbour f x
40		rawdon billingLayton lane - prever x
41		Rawdon Billing, this is a picturesq x
42	Jul 25, 2013 9:41 AM	- · · ·
43	-	I can't think of any that shouldn't be
44		the billing or at least the majority cx
45		all green belt and open green spaces
46	Jul 25, 2013 9:26 AM	
47	Jul 25, 2013 9:22 AM	
48	-	Rawdon BillingCanada Road x
49	Jul 25, 2013 9:20 AM	-
50	Jul 25, 2013 9:14 AM	•
51	Jul 25, 2013 9:11 AM	
52	Jul 25, 2013 9:09 AM	
53	Jul 25, 2013 9:08 AM	
54	Jul 24, 2013 2:53 PM	
55		cragg wood nurseriesrawdon billir x
56	Jul 24, 2013 2:48 PM	
57		conservation area (little London) + old rawdon high
58	Jul 24, 2013 2:40 PM	
59	Jul 24, 2013 2:31 PM	
60	Jul 24, 2013 2:23 PM	-
61		see points 91, 9.2, 9.3, 9.6, 9.7 & 9.8 below
62		the billing!! it would be an absolutex
63	Jul 24, 2013 2:02 PM	-
64	-	-
	Jul 24, 2013 1:45 PM	-
65		rawdon billing / all green areas ie x
66 67		rawdon billing - this is common larx
67 68		The Billing and surrounding land x
68	Jul 24, 2013 1:36 PM	
69 70		billings, all farmland, greenfields s x
70		Billing and other greenbelt sites x
71		billinggreen fields between rawdo x
72	Jul 24, 2013 1:32 PM	green belt

73	Jul 24, 2013 1:31 PM	rawdon billing x
74	Jul 24, 2013 1:31 PM	Layton Lane
75	Jul 24, 2013 1:30 PM	yes green belt
76	Jul 24, 2013 1:29 PM	the billing - this should not be touc x
77	Jul 24, 2013 1:28 PM	
78	Jul 24, 2013 1:28 PM	all greenbelt
79		billingpas landcanada road x
80		no but ensure developers contribute to local amenit
81	Jul 24, 2013 1:20 PM	
82		greenbeltconservation areas
83	Jul 24, 2013 1:19 PM	
84	Jul 24, 2013 1:16 PM	-
85		the billing and surrounding areaLc x
86		greent belt esp. billing x
87		Greenbelt and greenfield area est x
88	Jul 24, 2013 1:13 PM	J J J J J J J J J J J J J J J J J J J
89	Jul 24, 2013 1:13 PM	
90		conservation/green areas to be protected
91	Jul 24, 2013 1:11 PM	
92	Jul 24, 2013 1:10 PM	
93	Jul 24, 2013 1:10 PM	
94		Rawdon BillingCanada Road x
95	Jul 24, 2013 1:08 PM	•
96 07		Definitely the whole of the Billing at
97 08	Jul 24, 2013 1:07 PM	•
98	Jul 24, 2013 1:05 PM	•
99	Jul 24, 2013 1:04 PM	•
100 101		The Billing and the fields on Appe x
101	Jul 24, 2013 1:03 PM Jul 24, 2013 1:02 PM	the billing, this is a good walking sx
102		
103	Jul 24, 2013 1:00 PM	
104	•	sites that would mean building on fields
105	Jul 24, 2013 12:59 PM	
100	Jul 24, 2013 12:57 PM	•
107	Jul 24, 2013 12:57 PM	0
109	Jul 24, 2013 12:56 PM	
110	•	all greenbelt and greenfield sites
111	Jul 24, 2013 12:53 PM	
112	•	all areas around the billing x
113	Jul 24, 2013 12:52 PM	
114	Jul 24, 2013 12:51 PM	
115		billinglayton lanecanada road x
116	Jul 24, 2013 12:50 PM	• •
117	Jul 24, 2013 12:49 PM	
118	Jul 24, 2013 12:49 PM	•
119	•	billingeast of layton lane x
120		billingcanada roadivy house x
121	Jul 24, 2013 12:43 PM	
122	Jul 24, 2013 12:42 PM	
123	Jul 24, 2013 12:39 PM	green spaces need protecting
124	Jul 24, 2013 12:37 PM	green belts need protecting
125	Jul 24, 2013 12:35 PM	yes all green spaces
126		ref 2,3,6,7 green beltbuffer zone b x
127	Jul 24, 2013 12:31 PM	
128	Jul 24, 2013 12:29 PM	all sites at edge

129	Jul 24, 2013 12:28 PM	green spaces south of a65
130	-	billinglayton laneivy house x
131		billinglayton laneknott lanenew yo x
132	Jul 24, 2013 12:21 PM	-
133	Jul 24, 2013 12:19 PM	
134	Jul 24, 2013 12:17 PM	-
135	Jul 24, 2013 12:15 PM	
136	Jul 24, 2013 11:09 AM	•
137	Jul 24, 2013 11:06 AM	
138		Cragg Wood Conservation Area
139	-	The Billing as this was a present t x
140	Jul 24, 2013 10:54 AM	-
141	Jul 24, 2013 10:50 AM	
142	Jul 24, 2013 10:46 AM	
143		all suggested sites should be protected from develc
144		Site near top of New York LaneSite near Knott Lane
145	Jul 24, 2013 10:42 AM	
146	-	the Billing and surrounding fields x
147	Jul 24, 2013 10:38 AM	
148	Jul 24, 2013 10:35 AM	-
149	Jul 24, 2013 10:33 AM	-
150	Jul 24, 2013 10:30 AM	5
151	Jul 24, 2013 10:28 AM	
152	Jul 24, 2013 10:25 AM	•
153		The Billing All green and greenbel x
154	Jul 24, 2013 10:07 AM	
155	Jul 24, 2013 10:04 AM	
156	Jul 24, 2013 10:02 AM	-
157		billinggreen belt protected x
158		The Billing top most - but all greer x
159	Jul 24, 2013 9:56 AM	•
160 161		sites of historical interest if there should be any billing, cragwood, area around crex
162	-	
163	Jul 24, 2013 9:44 AM	
164	•	0,0
165	Jul 24, 2013 9:39 AM Jul 24, 2013 9:37 AM	
166	•	billing x BillingCragg Wood (all of it)All fiel x
167	Jul 24, 2013 9:33 AM	
168	•	billing, along a65, littlemoor x
169	-	Billing Hill ridge and surrounding ax
170	Jul 24, 2013 9:24 AM	
171	-	what is left of a lovely village should now be left with
172	Jul 24, 2013 9:18 AM	· · ·
173	Jul 24, 2013 9:15 AM	
174	Jul 24, 2013 9:13 AM	-
175	-	The BillingLand to East of Layton x
176	-	yes definitely the Billing - site $2 \times x$
177	Jul 24, 2013 8:57 AM	
178	Jul 23, 2013 3:39 PM	-
179	Jul 23, 2013 3:37 PM	-
180	Jul 23, 2013 3:34 PM	-
181	Jul 23, 2013 3:25 PM	
182		any sites adjacent to a65green beltlittlemoorgreen
183		green belt, new development should be brownfield
184	Jul 23, 2013 3:14 PM	-
	,	<b>v</b>

185	Jul 23, 2013 1:37 PM	anything green
186	Jul 23, 2013 1:28 PM	billingcrag woodlayton laneemme x
187	Jul 23, 2013 1:25 PM	all green field
188	Jul 23, 2013 1:22 PM	I strongly believe that Rawdon itself should be prote
189	Jul 23, 2013 1:16 PM	billing x
190	Jul 23, 2013 1:14 PM	billing x
191	Jul 23, 2013 1:12 PM	billing x
192	Jul 23, 2013 12:27 PM	billinggreen belt x
193	Jul 23, 2013 12:26 PM	rawdon is small village, any development would put
194	Jul 23, 2013 12:24 PM	billinglayton lane x
195	Jul 23, 2013 12:19 PM	woodlands drive and crag wood
196	Jul 23, 2013 12:08 PM	biling x
197	Jul 23, 2013 12:05 PM	greent belt valued, appreciated and protected. Glot
198	Jul 23, 2013 12:01 PM	
199	Jul 23, 2013 11:20 AM	
200	-	all sites in Rawdon should be protected
201	Jul 23, 2013 11:17 AM	
202		crag wood, woodlands drive
203	Jul 23, 2013 11:10 AM	-
204	Jul 23, 2013 11:08 AM	
205	Jul 23, 2013 11:07 AM	•
206	•	billing and surroundings, area for tx
207	Jul 23, 2013 10:49 AM	
208	-	billingfield east of knott lane x
209	Jul 23, 2013 10:44 AM	-
210	Jul 23, 2013 10:42 AM	
211	Jul 23, 2013 10:28 AM	
212	Jul 23, 2013 10:24 AM	
212	Jul 23, 2013 10:22 AM	•
214	Jul 23, 2013 10:20 AM	
215	-	it would be an act of vandalism an x
216	Jul 23, 2013 10:11 AM	
217	Jul 23, 2013 9:25 AM	•
218	Jul 23, 2013 9:23 AM	
219	Jul 23, 2013 9:22 AM	
220	Jul 23, 2013 9:11 AM	
221		Rawdon billing and surrounding fix
222	Jul 23, 2013 9:06 AM	
223	-	certainly the Billing area. also I feex
224	Jul 23, 2013 9:03 AM	
225		all green belt sites, removal of historical factory bui
226	Jul 23, 2013 8:56 AM	
227	Jul 23, 2013 8:53 AM	
228	Jul 23, 2013 8:49 AM	•
229	•	•
230	Jul 23, 2013 8:49 AM Jul 23, 2013 8:48 AM	
230	•	•
	-	playing fields and recreational parks
232		Billingall conservation areasthe gr x
233		The land around the Billing should x
234	Jul 23, 2013 8:46 AM	-
235	Jul 23, 2013 8:42 AM	•
236		the billing and surrounding x
237	Jul 23, 2013 8:32 AM	-
238	Jul 22, 2013 4:00 PM	
239	Jul 22, 2013 3:54 PM	-
240	Jul 22, 2013 3:22 PM	billing x

242         Jui 22, 2013 3:17 PM billing         x           243         Jui 22, 2013 3:16 PM crag woodbilling hill         x           244         Jui 22, 2013 3:16 PM rawdon billing         x           245         Jui 22, 2013 3:10 PM billinggreen belt         x           246         Jui 22, 2013 3:05 PM all of rawdon greenbelt (whats left of           249         Jui 22, 2013 3:05 PM all of rawdon greenbelt (whats left of           249         Jui 22, 2013 2:55 PM rawdon billing and surrounding cox           251         Jui 22, 2013 2:52 PM the billing         x           252         Jui 22, 2013 2:42 PM all sites         x           253         Jui 22, 2013 2:42 PM all sites         x           254         Jui 22, 2013 2:42 PM rawdon billing should be kept as ax         255           Jui 22, 2013 2:32 PM rawdon billing / land to the east cx         x         257           Jui 22, 2013 2:33 PM silling         x         258           Jui 22, 2013 2:33 PM billing         x         260           Jui 22, 2013 2:32 PM billing         x         261           Jui 22, 2013 2:32 PM billing         x         262           Jui 22, 2013 2:32 PM billing         x         263           Jui 22, 2013 2:32 PM billing         x           266         Jui			
243         Jul 22, 2013 3:16 PM crag woodbilling hill         x           244         Jul 22, 2013 3:16 PM rawdon billing         x           245         Jul 22, 2013 3:10 PM billing-resiston here is a problem n         246           247         Jul 22, 2013 3:10 PM billing-rese belt         x           248         Jul 22, 2013 3:05 PM all of rawdon greenbelt (whats left of           249         Jul 22, 2013 3:05 PM green belt, crag wood           250         Jul 22, 2013 2:55 PM rewdon billing and surrounding co x           251         Jul 22, 2013 2:49 PM all sites           252         Jul 22, 2013 2:42 PM rawdon billing           254         Jul 22, 2013 2:42 PM rawdon billing should be kept as a x           255         Jul 22, 2013 2:33 PM greenbelt sites, especially rawdon x           256         Jul 22, 2013 2:33 PM greenbelt sites, especially rawdon x           258         Jul 22, 2013 2:33 PM silling           260         Jul 22, 2013 2:32 PM all greenbelt and greenfield           261         Jul 22, 2013 2:32 PM all greenbelt and greenfield           262         Jul 22, 2013 2:32 PM all greenbelt and greenfield           263         Jul 22, 2013 2:32 PM all greenbelt and greenfield           264         Jul 22, 2013 2:23 PM greenbelt           265         Jul 22, 2013 2:23 PM greenbelt	241		
244Jul 22, 2013 3:16 PM rawdon billingx245Jul 22, 2013 3:12 PM 6 & 7 congestion here is a problem in246Jul 22, 2013 3:07 PM billing reen beltx247Jul 22, 2013 3:05 PM all of rawdon greenbelt (whats left of248Jul 22, 2013 3:05 PM all of rawdon greenbelt (whats left of249Jul 22, 2013 2:55 PM rawdon billing and surrounding co x251Jul 22, 2013 2:52 PM all sites252Jul 22, 2013 2:47 PM allotments & palying fields, ex Rawdo254Jul 22, 2013 2:42 PM that sites255Jul 22, 2013 2:42 PM all sites256Jul 22, 2013 2:42 PM all sites256Jul 22, 2013 2:33 PM greenbelt sites, especially rawdon x258Jul 22, 2013 2:37 PM billing259Jul 22, 2013 2:37 PM billing259Jul 22, 2013 2:37 PM billing260Jul 22, 2013 2:37 PM billing261Jul 22, 2013 2:32 PM all greenbelt and greenfield263Jul 22, 2013 2:32 PM billing264Jul 22, 2013 2:32 PM micklefield parr in particular but all gr265Jul 22, 2013 2:32 PM incklefield parr in particular but all gr266Jul 22, 2013 2:23 PM green belt270Jul 22, 2013 2:24 PM all greenbelt271Jul 22, 2013 2:23 PM green belt272Jul 22, 2013 2:23 PM green belt274Jul 22, 2013 2:32 PM inter more green268Jul 22, 2013 2:24 PM all greenbelt271Jul 22, 2013 2:20 PM Micklefield Parkthe Golf Course The 1272Jul 22, 2013 2:20 PM inte billing273Jul 22, 2013 1		-	-
245         Jul 22, 2013 3:12 PM         6 & 7 congestion here is a problem in           246         Jul 22, 2013 3:07 PM         the billing - area 2areas 6 & 7         x           247         Jul 22, 2013 3:05 PM         all of rawdon greenbelt (whats left of         249           Jul 22, 2013 2:05 PM         and on greenbelt (whats left of         249         Jul 22, 2013 2:52 PM         the billing and surrounding co x           251         Jul 22, 2013 2:42 PM         all sites         253         Jul 22, 2013 2:42 PM         and sites           253         Jul 22, 2013 2:42 PM         and on billing and surrounding co x         254         Jul 22, 2013 2:33 PM         and on billing x           255         Jul 22, 2013 2:34 PM all otherents & palying fields, ex Rawdo         255         Jul 22, 2013 2:38 PM         greenbelt sites, especially rawdon x           256         Jul 22, 2013 2:38 PM         greenbelt sites, especially rawdon x         258           259         Jul 22, 2013 2:36 PM         billing         x         261           261         Jul 22, 2013 2:35 PM         billing         x         261           264         Jul 22, 2013 2:32 PM         mickfeield parr in particular but all gr         264         Jul 22, 2013 2:32 PM         all greenbelt           266         Jul 22, 2013 2:23 PM         fil			• •
246         Jul 22, 2013 3:10 PM billinggreen belt         x           247         Jul 22, 2013 3:07 PM the billing - area 2areas 6 & 7         x           248         Jul 22, 2013 3:05 PM all of ravdon greenbelt (whats left of         249           Jul 22, 2013 2:55 PM ravdon greenbelt (whats left of         249         Jul 22, 2013 2:55 PM ravdon greenbelt (whats left of           250         Jul 22, 2013 2:24 PM the billing and surrounding co x         251         Jul 22, 2013 2:47 PM all others & palying fields, ex Rawdo           253         Jul 22, 2013 2:47 PM all others & palying fields, ex Rawdo         254         Jul 22, 2013 2:49 PM ravdon billing should be kept as a x           256         Jul 22, 2013 2:38 PM greenbelt sites, especially rawdon x         255         Jul 22, 2013 2:37 PM billing         x           258         Jul 22, 2013 2:32 PM billing         x         261         Jul 22, 2013 2:32 PM billing         x           261         Jul 22, 2013 2:32 PM billing         x         262         Jul 22, 2013 2:32 PM billing         x           264         Jul 22, 2013 2:32 PM billing         x         266         Jul 22, 2013 2:32 PM billing         x           266         Jul 22, 2013 2:32 PM billing         x         266         Jul 22, 2013 2:32 PM billing         x           266         Jul 22, 2013 2:23 PM isprenbelt         Jul 22			•
247       Jul 22, 2013 3:07 PM the billing - area 2areas 6 & 7 x         248       Jul 22, 2013 3:05 PM and of rawdon greenbelt (whats left of         249       Jul 22, 2013 2:55 PM green belt, crag wood         250       Jul 22, 2013 2:55 PM rawdon billing and surrounding co x         251       Jul 22, 2013 2:52 PM the billing       x         252       Jul 22, 2013 2:47 PM allotments & palying fields, ex Rawdo         254       Jul 22, 2013 2:42 PM rawdon billing should be kept as ax         255       Jul 22, 2013 2:38 PM greenbelt sites, especially rawdon x         258       Jul 22, 2013 2:35 PM billing       x         259       Jul 22, 2013 2:35 PM billing       x         258       Jul 22, 2013 2:35 PM billing       x         260       Jul 22, 2013 2:35 PM billing       x         261       Jul 22, 2013 2:35 PM billing       x         262       Jul 22, 2013 2:35 PM billing       x         263       Jul 22, 2013 2:32 PM all greenbelt and greenfield         263       Jul 22, 2013 2:32 PM milling / land to the east cx         266       Jul 22, 2013 2:32 PM all greenbelt         266       Jul 22, 2013 2:32 PM milling / land to the east cx         266       Jul 22, 2013 2:32 PM green belt         267       Jul 22, 2013 2:23 PM green belt			
248         Jul 22, 2013 3:05 PM all of rawdon greenbelt (whats left of           249         Jul 22, 2013 2:55 PM rawdon billing and surrounding co x           250         Jul 22, 2013 2:52 PM the billing           251         Jul 22, 2013 2:52 PM the billing           252         Jul 22, 2013 2:49 PM all sites           253         Jul 22, 2013 2:42 PM rawdon billing           254         Jul 22, 2013 2:42 PM rawdon billing should be kept as ax           255         Jul 22, 2013 2:38 PM greenbelt sites, especially rawdonx           258         Jul 22, 2013 2:35 PM billing         x           259         Jul 22, 2013 2:35 PM billing         x           260         Jul 22, 2013 2:35 PM billing         x           261         Jul 22, 2013 2:35 PM billing         x           262         Jul 22, 2013 2:35 PM billing         x           263         Jul 22, 2013 2:32 PM micklefield parr in particular but all gr         x           264         Jul 22, 2013 2:30 PM the billing         x           265         Jul 22, 2013 2:30 PM incklefield parr in particular but all gr         x           266         Jul 22, 2013 2:20 PM micklefield park the Golf Course The T         y           271         Jul 22, 2013 2:23 PM Sporting facilities - Rawdon Cricket C         y           273 <t< th=""><th></th><th>-</th><th></th></t<>		-	
249       Jul 22, 2013 3:05 PM green belt, crag wood         250       Jul 22, 2013 2:55 PM rawdon billing and surrounding co x         251       Jul 22, 2013 2:49 PM all sites         252       Jul 22, 2013 2:49 PM all sites         253       Jul 22, 2013 2:49 PM all sites         254       Jul 22, 2013 2:40 PM rawdon billing should be kept as ax         255       Jul 22, 2013 2:38 PM greenbelt sites, especially rawdonx         256       Jul 22, 2013 2:37 PM billing         258       Jul 22, 2013 2:37 PM billing         259       Jul 22, 2013 2:35 PM billing         261       Jul 22, 2013 2:35 PM billing         262       Jul 22, 2013 2:35 PM billing         263       Jul 22, 2013 2:32 PM all greenbelt and greenfield         264       Jul 22, 2013 2:32 PM micklefield parr in particular but all gr         265       Jul 22, 2013 2:30 PM theilling       x         266       Jul 22, 2013 2:23 PM green belt       x         266       Jul 22, 2013 2:23 PM green belt       x         269       Jul 22, 2013 2:23 PM sporting facilities - Rawdon Cricket C       x         270       Jul 22, 2013 2:23 PM green belt       x         269       Jul 22, 2013 2:20 PM Micklefield Parkthe Golf CourseThe T       x         271       Jul 22, 2013 2:20 PM Mic			-
250         Jul 22, 2013 2:55 PM rawdon billing and surrounding co x           251         Jul 22, 2013 2:52 PM the billing         x           252         Jul 22, 2013 2:47 PM all sites         x           253         Jul 22, 2013 2:47 PM allotments & palying fields, ex Rawdo         254           254         Jul 22, 2013 2:47 PM allotments & palying fields, ex Rawdo         255           255         Jul 22, 2013 2:47 PM allotments & palying fields, ex Rawdo         255           256         Jul 22, 2013 2:38 PM rawdon billing should be kept as a x         257           257         Jul 22, 2013 2:36 PM Bawdon Billing / land to the east c x         260           260         Jul 22, 2013 2:35 PM billing         x           261         Jul 22, 2013 2:32 PM all greenbelt and greenfield         262           263         Jul 22, 2013 2:32 PM micklefield parr in particular but all gr         264           264         Jul 22, 2013 2:32 PM rawdon billing         x           265         Jul 22, 2013 2:22 PM all greenbelt         266           266         Jul 22, 2013 2:23 PM green belt         269           268         Jul 22, 2013 2:22 PM all greenbelt         271           271         Jul 22, 2013 2:22 PM all greenbelt         271           272         Jul 22, 2013 2:22 PM all greenbelt         2			,
251       Jul 22, 2013 2:52 PM the billing       x         252       Jul 22, 2013 2:49 PM all sites         253       Jul 22, 2013 2:47 PM allotments & palying fields, ex Rawdo         254       Jul 22, 2013 2:42 PM rawdon billing       x         255       Jul 22, 2013 2:38 PM greenbelt sites, especially rawdonx       z         256       Jul 22, 2013 2:33 PM greenbelt sites, especially rawdonx       z         257       Jul 22, 2013 2:33 PM greenbelt sites, especially rawdonx       z         258       Jul 22, 2013 2:35 PM billing       x         260       Jul 22, 2013 2:35 PM billing       x         261       Jul 22, 2013 2:32 PM micklefield parr in particular but all gr       z         263       Jul 22, 2013 2:30 PM tittle londonthe billing       x         266       Jul 22, 2013 2:30 PM tittle londonthe billing       x         266       Jul 22, 2013 2:23 PM green belt       z         270       Jul 22, 2013 2:23 PM green belt       z         270       Jul 22, 2013 2:23 PM green belt       z         271       Jul 22, 2013 2:23 PM green belt       z         272       Jul 22, 2013 2:23 PM green belt       z         273       Jul 22, 2013 2:23 PM green belt       z         274       Jul 22, 2013 2:02 PM kawdon billing			
252       Jul 22, 2013 2:49 PM       all sites         253       Jul 22, 2013 2:47 PM       allotments & palying fields, ex Rawdd         254       Jul 22, 2013 2:42 PM       rawdon billing       x         255       Jul 22, 2013 2:32 PM       rawdon billing should be kept as ax         257       Jul 22, 2013 2:33 PM       grawdon billing       selectally rawdonx         258       Jul 22, 2013 2:35 PM       billing       x         259       Jul 22, 2013 2:32 PM       billing       x         261       Jul 22, 2013 2:32 PM       all greenbelt and greenfield         263       Jul 22, 2013 2:32 PM       all greenbelt and greenfield         263       Jul 22, 2013 2:32 PM       micklefield parr in particular but all gr         264       Jul 22, 2013 2:30 PM the billing       x         265       Jul 22, 2013 2:30 PM the billing       x         266       Jul 22, 2013 2:28 PM       rawdon billing       x         266       Jul 22, 2013 2:28 PM       rawdon billing       x         266       Jul 22, 2013 2:29 PM       all greenbelt       x         267       Jul 22, 2013 2:20 PM       micklefield Parkthe Golf CourseTheT       x         271       Jul 22, 2013 2:17 PM       Rawdon billing       x <th></th> <td></td> <td></td>			
253       Jul 22, 2013 2:47 PM       allotments & palying fields, ex Rawdo         254       Jul 22, 2013 2:42 PM       rawdon billing       x         255       Jul 22, 2013 2:38 PM       rawdon billing should be kept as a x         257       Jul 22, 2013 2:38 PM       greenbelt sites, especially rawdon x         258       Jul 22, 2013 2:35 PM       billing       / and to the east cx         260       Jul 22, 2013 2:35 PM       billing       / and to the east cx         261       Jul 22, 2013 2:35 PM       all       greenbelt and greenfield         263       Jul 22, 2013 2:30 PM       all       greenbelt and greenfield         264       Jul 22, 2013 2:30 PM       micklefield parr in particular but all gr         265       Jul 22, 2013 2:30 PM       micklefield parr in particular but all gr         266       Jul 22, 2013 2:23 PM       green belt         269       Jul 22, 2013 2:23 PM       green belt         269       Jul 22, 2013 2:23 PM       all greenbelt         270       Jul 22, 2013 2:23 PM       and greenbelt         271       Jul 22, 2013 2:23 PM       and greenbelt         272       Jul 22, 2013 2:23 PM       and greenbelt         271       Jul 22, 2013 2:20 PM       micklefield Parkthe Golf CourseThe 1			-
254       Jul 22, 2013 2:42 PM       rawdon billing       x         255       Jul 22, 2013 2:38 PM       rawdon billing should be kept as a x         256       Jul 22, 2013 2:38 PM       rawdon billing should be kept as a x         257       Jul 22, 2013 2:38 PM       greenbelt sites, especially rawdon x         258       Jul 22, 2013 2:35 PM       billing       x         260       Jul 22, 2013 2:35 PM       billing       x         261       Jul 22, 2013 2:35 PM       billing       x         263       Jul 22, 2013 2:32 PM       all greenbelt and greenfield       x         263       Jul 22, 2013 2:32 PM       micklefield parr in particular but all gr       x         264       Jul 22, 2013 2:32 PM       mekkefield parr in particular but all gr       x         266       Jul 22, 2013 2:32 PM       readon billing       x         266       Jul 22, 2013 2:20 PM       readon billing       x         267       Jul 22, 2013 2:20 PM       preen belt       x         269       Jul 22, 2013 2:20 PM       micklefield Parkthe Golf CourseThe T       x         271       Jul 22, 2013 2:17 PM       Rawdon billing and surrounding x       x         273       Jul 22, 2013 2:17 PM       Rawdon billing and surrounding x		-	
255       Jul 22, 2013 2:40 PM       all sites         256       Jul 22, 2013 2:38 PM       rawdon billing should be kept as a x         257       Jul 22, 2013 2:38 PM       greenbelt sites, especially rawdon x         258       Jul 22, 2013 2:35 PM       Billing       x         260       Jul 22, 2013 2:35 PM       Billing       x         261       Jul 22, 2013 2:35 PM       Billing       x         262       Jul 22, 2013 2:32 PM       all greenbelt and greenfield         263       Jul 22, 2013 2:32 PM       all greenbelt and greenfield         264       Jul 22, 2013 2:32 PM       micklefield parr in particular but all gr         266       Jul 22, 2013 2:32 PM       rawdon billing       x         266       Jul 22, 2013 2:32 PM       rawdon billing       x         267       Jul 22, 2013 2:23 PM       green belt       x         268       Jul 22, 2013 2:23 PM       greenbelt       x         270       Jul 22, 2013 2:24 PM       all greenbelt       x         271       Jul 22, 2013 2:17 PM       Rawdon billing and surrounding x       x         273       Jul 22, 2013 2:17 PM       rawdon billing and surrounding x       x         274       Jul 22, 2013 1:07 PM       rawdon Billing and surround			
256       Jul 22, 2013 2:38 PM       rawdon billing should be kept as a x         257       Jul 22, 2013 2:37 PM       Billing       x         258       Jul 22, 2013 2:36 PM       Rawdon Billing / land to the east c x         260       Jul 22, 2013 2:35 PM       Billing       x         261       Jul 22, 2013 2:32 PM       all greenbelt and greenfield       x         262       Jul 22, 2013 2:32 PM       micklefield parr in particular but all gr       x         263       Jul 22, 2013 2:30 PM       the billing       x         264       Jul 22, 2013 2:30 PM       the billing       x         265       Jul 22, 2013 2:20 PM       title londonthe billing       x         266       Jul 22, 2013 2:20 PM       title more green       x         268       Jul 22, 2013 2:23 PM       greenbelt       x         269       Jul 22, 2013 2:23 PM       greenbelt       x         270       Jul 22, 2013 2:20 PM       Micklefield Parkthe Golf CourseThe T       x         271       Jul 22, 2013 2:19 PM       Micklefield Parkthe Golf CourseThe T       x         272       Jul 22, 2013 2:17 PM       Rawdon billing and surrounding x       x         273       Jul 22, 2013 2:07 PM       the billing x       x		-	•
257Jul 22, 2013 2:38 PMgreenbelt sites, especially rawdon x258Jul 22, 2013 2:37 PMbillingx259Jul 22, 2013 2:36 PMRawdon Billing / land to the east c x260Jul 22, 2013 2:35 PMbillingx261Jul 22, 2013 2:32 PMall262Jul 22, 2013 2:32 PMall greenbelt and greenfield263Jul 22, 2013 2:30 PMmicklefield parr in particular but all gr264Jul 22, 2013 2:30 PMthe billingx265Jul 22, 2013 2:30 PMthe billingx266Jul 22, 2013 2:28 PMrawdon billingx267Jul 22, 2013 2:29 PMgreen beltx268Jul 22, 2013 2:29 PMgreen beltx269Jul 22, 2013 2:29 PMall greenbeltx271Jul 22, 2013 2:20 PMMicklefield Parkthe Golf CourseThe T272Jul 22, 2013 2:19 PMRawdon billingx273Jul 22, 2013 2:17 PMRawdon billingx274Jul 22, 2013 2:00 PMNo commentx275Jul 22, 2013 1:07 PMThe BillingMicklefield ParkWhitels x279Jul 22, 2013 1:07 PMThe Billing and surrounding x281Jul 22, 2013 1:259 PMRawdon Billingx283Jul 22, 2013 1:259 PMRawdon Billing and surrounding fi x284Jul 22, 2013 1:259 PMRawdon Billing and surrounding fi x285Jul 22, 2013 1:254 PMRawdon Billing area as its a site ox288Jul 22, 2013 1:254 PMRawdon Billing area		-	
258         Jul 22, 2013 2:37 PM         billing         x           259         Jul 22, 2013 2:36 PM         Rawdon Billing / land to the east c x           260         Jul 22, 2013 2:35 PM         billing         x           261         Jul 22, 2013 2:32 PM         all greenbelt and greenfield           263         Jul 22, 2013 2:32 PM         all greenbelt and greenfield           264         Jul 22, 2013 2:30 PM         the billing         x           266         Jul 22, 2013 2:28 PM         rawdon billing         x           266         Jul 22, 2013 2:26 PM         Little nore green         x           268         Jul 22, 2013 2:23 PM         green belt         x           269         Jul 22, 2013 2:20 PM         Little more green         x           269         Jul 22, 2013 2:20 PM         all greenbelt         x           271         Jul 22, 2013 2:20 PM         ilttle more green         x           273         Jul 22, 2013 2:17 PM         Rawdon billing         x           274         Jul 22, 2013 2:07 PM         Its essential that we maintain some g           276         Jul 22, 2013 1:07 PM         The billing and surrounding x           277         Jul 22, 2013 1:04 PM         Rawdon Billing and surrounding fx			
259         Jul 22, 2013 2:36 PM         Rawdon Billing / land to the east cx           260         Jul 22, 2013 2:35 PM         billing         x           261         Jul 22, 2013 2:32 PM         all greenbelt and greenfield           263         Jul 22, 2013 2:32 PM         all greenbelt and greenfield           264         Jul 22, 2013 2:30 PM         micklefield parr in particular but all gr           265         Jul 22, 2013 2:30 PM         the billing         x           266         Jul 22, 2013 2:28 PM         rawdon billing         x           266         Jul 22, 2013 2:28 PM         green belt         z           268         Jul 22, 2013 2:23 PM         green belt         z           269         Jul 22, 2013 2:22 PM         all greenbelt         z           270         Jul 22, 2013 2:20 PM         Micklefield Parkthe Golf CourseThe T         z           271         Jul 22, 2013 2:17 PM         Rawdon billing         x           273         Jul 22, 2013 2:07 PM         listle more greenthe billing         x           274         Jul 22, 2013 2:07 PM         ts essential that we maintain some g         z           274         Jul 22, 2013 1:07 PM         ts essential that we maintain some g         z           276         Jul 2		-	
260Jul 22, 2013 2:35 PMbillingx261Jul 22, 2013 2:32 PMall262Jul 22, 2013 2:32 PMall greenbelt and greenfield263Jul 22, 2013 2:32 PMmicklefield parr in particular but all gr264Jul 22, 2013 2:30 PMthe billingx265Jul 22, 2013 2:30 PMthe billingx266Jul 22, 2013 2:26 PMlittle londonthe billingx267Jul 22, 2013 2:23 PMgreen belt268Jul 22, 2013 2:23 PMgreen belt269Jul 22, 2013 2:23 PMSporting facilities - Rawdon Cricket C270Jul 22, 2013 2:22 PMall greenbelt271Jul 22, 2013 2:20 PMMicklefield Parkthe Golf CourseThe T272Jul 22, 2013 2:17 PMRawdon billingx273Jul 22, 2013 2:17 PMRawdon billingx274Jul 22, 2013 2:07 PMIts essential that we maintains ome gx276Jul 22, 2013 2:02 PMIts essential that we maintains ome gx277Jul 22, 2013 1:07 PMThe Billing Micklefield ParkWhitels xx279Jul 22, 2013 1:07 PMThe Billing and surrounding xx280Jul 22, 2013 1:259 PMRawdon Billingx281Jul 22, 2013 1:254 PMRawdon Billing and surrounding fixx282Jul 22, 2013 1:254 PMRawdon Billing and surrounding fixx283Jul 22, 2013 1:254 PMany greenfield and greenbelt sitesx286Jul 22, 2013 1:245 PMany greenfield and greenbelt s		-	•
261       Jul 22, 2013 2:34 PM all         262       Jul 22, 2013 2:32 PM all greenbelt and greenfield         263       Jul 22, 2013 2:32 PM micklefield parr in particular but all gr         264       Jul 22, 2013 2:30 PM the billing       x         265       Jul 22, 2013 2:30 PM little londonthe billing       x         266       Jul 22, 2013 2:26 PM Little more green       x         268       Jul 22, 2013 2:23 PM green belt       x         269       Jul 22, 2013 2:22 PM all greenbelt       x         270       Jul 22, 2013 2:22 PM all greenbelt       x         271       Jul 22, 2013 2:20 PM little more green       x         272       Jul 22, 2013 2:21 PM all greenbelt       x         273       Jul 22, 2013 2:17 PM Rawdon billing       x         274       Jul 22, 2013 2:07 PM little more greenthe billing       x         275       Jul 22, 2013 2:07 PM the billing       x         276       Jul 22, 2013 1:07 PM The BillingMicklefield ParkWhitels x       x         279       Jul 22, 2013 1:07 PM The Billing and surrounding fix       x         280       Jul 22, 2013 1:259 PM Rawdon Billing       x         281       Jul 22, 2013 1:259 PM Rawdon Billing and surrounding fix       x         282       Jul 22, 2013 1:259 PM Rawdon Bi			-
262Jul 22, 2013 2:32 PMall greenbelt and greenfield263Jul 22, 2013 2:32 PMmicklefield parr in particular but all gr264Jul 22, 2013 2:30 PMthe billingx265Jul 22, 2013 2:30 PMtittle londonthe billingx266Jul 22, 2013 2:28 PMrawdon billingx267Jul 22, 2013 2:28 PMrawdon billingx268Jul 22, 2013 2:23 PMgreen belt269Jul 22, 2013 2:23 PMSporting facilities - Rawdon Cricket C270Jul 22, 2013 2:22 PMall greenbelt271Jul 22, 2013 2:20 PMMicklefield Parkthe Golf Course The T272Jul 22, 2013 2:17 PMRawdon billingx273Jul 22, 2013 2:17 PMRawdon billingx274Jul 22, 2013 2:07 PMIts essential that we maintain some gx276Jul 22, 2013 1:07 PMThe BillingMicklefield ParkWhitela x279Jul 22, 2013 1:07 PMThe Billing and surrounding fi x280Jul 22, 2013 1:259 PMRawdon Billingx281Jul 22, 2013 1:250 PMRawdon Billingx283Jul 22, 2013 1:250 PMand east of Layton x284Jul 22, 2013 1:250 PMand greenbelt stes285Jul 22, 2013 1:250 PMand east of Layton x285Jul 22, 2013 1:250 PMand east of Layton x286Jul 22, 2013 1:250 PMand east of Layton x287Jul 22, 2013 1:250 PMand greenbelt stes286Jul 22, 2013 1:240 PMRawdon Billing area as its			
263Jul 22, 2013 2:32 PMmicklefield parr in particular but all gr264Jul 22, 2013 2:30 PMthe billingx265Jul 22, 2013 2:30 PMlittle londonthe billingx266Jul 22, 2013 2:28 PMrawdon billingx267Jul 22, 2013 2:23 PMgreen belt268Jul 22, 2013 2:23 PMgreen belt269Jul 22, 2013 2:23 PMgreen belt270Jul 22, 2013 2:20 PMall greenbelt271Jul 22, 2013 2:20 PMlittle more greenthe billingx273Jul 22, 2013 2:10 PMlittle more greenthe billingx274Jul 22, 2013 2:17 PMRawdon billing and surroundingx275Jul 22, 2013 2:07 PMIts essential that we maintain some g276Jul 22, 2013 1:07 PMThe BillingMicklefield ParkWhitelax279Jul 22, 2013 1:07 PMThe Billing and greenbeltsx280Jul 22, 2013 1:259 PMRawdon Billingx281Jul 22, 2013 1:254 PMRawdon Billingx283Jul 22, 2013 1:250 PM2: the billing and surrounding fix284Jul 22, 2013 1:250 PM2: the billing and surrounding areaA285Jul 22, 2013 1:245 PMRawdon Billing area sits a site ox288Jul 22, 2013 1:245 PMRawdon Billing area as its a site ox289Jul 22, 2013 1:245 PMRawdon Billing area as its a site ox288Jul 22, 2013 1:245 PMRawdon Billing area as its a site ox289Jul 22, 2013 1:245 PMRawdon Billing or the people to wx<		-	
264Jul 22, 2013 2:30 PMthe billingx265Jul 22, 2013 2:30 PMlittle londonthe billingx266Jul 22, 2013 2:28 PMrawdon billingx267Jul 22, 2013 2:28 PMgreen belt268Jul 22, 2013 2:23 PMgreen belt269Jul 22, 2013 2:23 PMSporting facilities - Rawdon Cricket C270Jul 22, 2013 2:20 PMall greenbelt271Jul 22, 2013 2:20 PMmicklefield Parkthe Golf CourseThe T272Jul 22, 2013 2:13 PMrawdon billingx273Jul 22, 2013 2:17 PMRawdon billingx274Jul 22, 2013 2:07 PMIts essential that we maintain some g276Jul 22, 2013 1:07 PMIts essential that we maintain some g277Jul 22, 2013 1:07 PMThe BillingMicklefield ParkWhitela x279Jul 22, 2013 1:07 PMThe Billing and greenbelts280Jul 22, 2013 1:07 PMThe Billing and surrounding fi x281Jul 22, 2013 1:259 PMRawdon Billing283Jul 22, 2013 1:250 PMRawdon Billing284Jul 22, 2013 1:250 PM2: the billing3: land east of Layton x285Jul 22, 2013 1:246 PMang greenfield ang greenbelt sites286Jul 22, 2013 1:245 PMall greenfield aspecially Rawdon F287Jul 22, 2013 1:242 PMRawdon Billing area as its a site o x288Jul 22, 2013 1:243 PMAll greenfield aspecially Rawdon F289Jul 22, 2013 1:238 PMAll290Jul 22, 2013 1:238 PMAll			
265       Jul 22, 2013 2:30 PM       little londonthe billing       x         266       Jul 22, 2013 2:28 PM       rawdon billing       x         267       Jul 22, 2013 2:26 PM       Little more green         268       Jul 22, 2013 2:23 PM       green belt         269       Jul 22, 2013 2:23 PM       sporting facilities - Rawdon Cricket C         270       Jul 22, 2013 2:22 PM       all greenbelt         271       Jul 22, 2013 2:20 PM       Micklefield Parkthe Golf CourseThe T         272       Jul 22, 2013 2:19 PM       little more greenthe billing       x         273       Jul 22, 2013 2:17 PM       Rawdon billing       x         274       Jul 22, 2013 2:07 PM       Its essential that we maintain some g         276       Jul 22, 2013 2:07 PM       Its essential that we maintain some g         277       Jul 22, 2013 1:00 PM       No comment         278       Jul 22, 2013 1:07 PM       The Billing and greenbelts         280       Jul 22, 2013 1:04 PM       Rawdon Billing       x         281       Jul 22, 2013 1:259 PM       Rawdon Billing and surrounding fix       x         282       Jul 22, 2013 1:259 PM       Rawdon Billing       x         283       Jul 22, 2013 1:254 PM       Rawdon Billing and surrounding a		-	
266       Jul 22, 2013 2:28 PM       rawdon billing       x         267       Jul 22, 2013 2:26 PM       Little more green         268       Jul 22, 2013 2:23 PM       green belt         269       Jul 22, 2013 2:23 PM       Sporting facilities - Rawdon Cricket C         270       Jul 22, 2013 2:20 PM       all greenbelt         271       Jul 22, 2013 2:20 PM       micklefield Parkthe Golf Course The T         272       Jul 22, 2013 2:19 PM       little more greenthe billing       x         273       Jul 22, 2013 2:17 PM       Rawdon billing and surrounding       x         274       Jul 22, 2013 2:07 PM       Its essential that we maintain some g         276       Jul 22, 2013 2:02 PM       No comment         278       Jul 22, 2013 1:07 PM       The Billing Micklefield ParkWhitela x         279       Jul 22, 2013 1:07 PM       The Billing and greenbelts       x         280       Jul 22, 2013 1:259 PM       Rawdon Billing       x         281       Jul 22, 2013 1:259 PM       Rawdon Billing and surrounding fix       x         283       Jul 22, 2013 1:250 PM       2:the billing3: land east of Layton x       x         284       Jul 22, 2013 1:250 PM       2:the billing3: land east of Layton x       x         285       <		-	•
267       Jul 22, 2013 2:26 PM       Little more green         268       Jul 22, 2013 2:23 PM       green belt         269       Jul 22, 2013 2:23 PM       Sporting facilities - Rawdon Cricket C         270       Jul 22, 2013 2:22 PM       all greenbelt         271       Jul 22, 2013 2:20 PM       Micklefield Parkthe Golf CourseThe T         272       Jul 22, 2013 2:19 PM       Mittle more greenthe billing       x         273       Jul 22, 2013 2:17 PM       Rawdon billing and surrounding       x         274       Jul 22, 2013 2:07 PM       Its essential that we maintain some g         276       Jul 22, 2013 2:00 PM       No comment         278       Jul 22, 2013 1:00 PM       No comment         279       Jul 22, 2013 1:07 PM       The Billing and greenbelts       x         280       Jul 22, 2013 1:259 PM       Rawdon Billing       x         281       Jul 22, 2013 1:259 PM       Rawdon Billing       x         283       Jul 22, 2013 1:250 PM       Rawdon Billing       x         284       Jul 22, 2013 1:250 PM       PM       any greenfield and greenbelt sites         286       Jul 22, 2013 1:246 PM       Rawdon Billing and surrounding areaA x       2: the billing3: land east of Layton x         285       Jul 22,			-
268Jul 22, 2013 2:23 PMgreen belt269Jul 22, 2013 2:23 PMSporting facilities - Rawdon Cricket C270Jul 22, 2013 2:22 PMall greenbelt271Jul 22, 2013 2:20 PMMicklefield Parkthe Golf CourseThe T272Jul 22, 2013 2:19 PMlittle more greenthe billing273Jul 22, 2013 2:17 PMRawdon billing and surrounding274Jul 22, 2013 2:07 PMIts essential that we maintain some g276Jul 22, 2013 2:00 PMthe billing277Jul 22, 2013 2:00 PMNo comment278Jul 22, 2013 1:07 PMThe Billing and greenbelts280Jul 22, 2013 1:07 PMThe Billing and surrounding fi x281Jul 22, 2013 1:259 PMRawdon Billing283Jul 22, 2013 1:259 PMRawdon Billing284Jul 22, 2013 1:250 PM2: the Billing3: land east of Layton x285Jul 22, 2013 1:250 PM2: the Billing3: land east of Layton x286Jul 22, 2013 1:245 PMRawdon Billing area as its a site ox287Jul 22, 2013 1:245 PMRawdon Billing area as its a site ox288Jul 22, 2013 1:245 PMRawdon Billing area as its a site ox289Jul 22, 2013 1:238 PMAll290Jul 22, 2013 1:234 PMAll290Jul 22, 2013 1:234 PMAll areas! As the existing roads and s		-	5
269Jul 22, 2013 2:23 PMSporting facilities - Rawdon Cricket C270Jul 22, 2013 2:22 PMall greenbelt271Jul 22, 2013 2:20 PMMicklefield Parkthe Golf CourseThe T272Jul 22, 2013 2:19 PMlittle more greenthe billingx273Jul 22, 2013 2:17 PMRawdon billing and surroundingx274Jul 22, 2013 2:07 PMIts essential that we maintain some g276Jul 22, 2013 2:02 PMIts essential that we maintain some g277Jul 22, 2013 2:02 PMIts essential that we maintain some g276Jul 22, 2013 1:07 PMNo comment278Jul 22, 2013 1:07 PMThe BillingMicklefield ParkWhitela x279Jul 22, 2013 1:07 PMRawdon Billingx280Jul 22, 2013 1:259 PMRawdon Billingx281Jul 22, 2013 1:254 PMRawdon Billingx283Jul 22, 2013 12:54 PMRawdon Billing and surrounding fi x284Jul 22, 2013 12:54 PMany greenfield and greenbelt sites285Jul 22, 2013 12:54 PMany greenfield and greenbelt sites286Jul 22, 2013 12:46 PMany greenfield and greenbelt sites287Jul 22, 2013 12:45 PMand greenbelt sites a site ox288Jul 22, 2013 12:38 PMAll290Jul 22, 2013 12:34 PMAll291Jul 22, 2013 12:34 PMAll areas! As the existing roads and s		-	•
270Jul 22, 2013 2:22 PMall greenbelt271Jul 22, 2013 2:20 PMMicklefield Parkthe Golf CourseThe T272Jul 22, 2013 2:19 PMlittle more greenthe billingx273Jul 22, 2013 2:17 PMRawdon billing and surroundingx274Jul 22, 2013 2:07 PMIts essential that we maintain some g276Jul 22, 2013 2:02 PMthe billingx277Jul 22, 2013 2:00 PMNo comment278Jul 22, 2013 1:07 PMThe BillingMicklefield ParkWhitela x279Jul 22, 2013 1:07 PMThe Billing and greenbeltsx280Jul 22, 2013 1:07 PMRawdon Billingx281Jul 22, 2013 1:259 PMRawdon Billing and surrounding fi x282Jul 22, 2013 1:250 PMRawdon Billing and surrounding fi x283Jul 22, 2013 1:250 PM2: the billing3: land east of Layton x285Jul 22, 2013 1:246 PMany greenfield and greenbelt sites286Jul 22, 2013 1:245 PMall greenfield aspecially Rawdon Ex287Jul 22, 2013 1:245 PMAll greenfield aspecially Rawdon Ex288Jul 22, 2013 1:242 PMRawdon Billing area as its a site o x288Jul 22, 2013 1:238 PMAll290Jul 22, 2013 12:34 PMAll291Jul 22, 2013 12:34 PMAll areas! As the existing roads and s		-	•
271Jul 22, 2013 2:20 PMMicklefield Parkthe Golf CourseThe T272Jul 22, 2013 2:19 PMlittle more greenthe billingx273Jul 22, 2013 2:17 PMRawdon billing and surroundingx274Jul 22, 2013 2:07 PMIts essential that we maintain some g275Jul 22, 2013 2:07 PMIts essential that we maintain some g276Jul 22, 2013 2:00 PMNo comment278Jul 22, 2013 1:07 PMThe BillingMicklefield ParkWhitela x279Jul 22, 2013 1:07 PMThe Billing and greenbeltsx280Jul 22, 2013 1:07 PMRawdon Billingx281Jul 22, 2013 1:259 PMRawdon Billing and surrounding fi x282Jul 22, 2013 1:259 PMRawdon Billing and surrounding fi x283Jul 22, 2013 1:250 PM2: the billing3: land east of Layton x285Jul 22, 2013 1:246 PMany greenfield and greenbelt sites286Jul 22, 2013 1:245 PMall greenfield aspecially Rawdon Ex287Jul 22, 2013 1:245 PMRawdon Billing area as its a site o x288Jul 22, 2013 1:242 PMRawdon Billing for the people to w x289Jul 22, 2013 1:238 PMAll290Jul 22, 2013 12:34 PMAll291Jul 22, 2013 12:34 PMAll areas! As the existing roads and s			
272Jul 22, 2013 2:19 PMlittle more greenthe billingx273Jul 22, 2013 2:17 PMRawdon billingx274Jul 22, 2013 2:13 PMrawdon billing and surroundingx275Jul 22, 2013 2:07 PMIts essential that we maintain some g276Jul 22, 2013 2:02 PMthe billingx277Jul 22, 2013 2:00 PMNo comment278Jul 22, 2013 1:07 PMThe BillingMicklefield ParkWhitela x279Jul 22, 2013 1:07 PMThe Billing and greenbeltsx280Jul 22, 2013 1:259 PMRawdon Billingx281Jul 22, 2013 1:259 PMRawdon Billing and surrounding fi x283Jul 22, 2013 1:250 PMThe Billing and surrounding areaA x284Jul 22, 2013 1:250 PM2: the billing3: land east of Layton x285Jul 22, 2013 1:246 PMany greenfield and greenbelt sites286Jul 22, 2013 1:245 PMall greenfield aspecially Rawdon Ex287Jul 22, 2013 1:245 PMall greenfield aspecially Rawdon Ex288Jul 22, 2013 1:245 PMRawdon Billing area as its a site o x288Jul 22, 2013 1:245 PMRawdon Billing for the people to w x289Jul 22, 2013 1:238 PMAll290Jul 22, 2013 1:234 PMAll291Jul 22, 2013 1:234 PMAll areas! As the existing roads and s			-
273Jul 22, 2013 2:17 PMRawdon billingx274Jul 22, 2013 2:13 PMrawdon billing and surroundingx275Jul 22, 2013 2:07 PMIts essential that we maintain some g276Jul 22, 2013 2:02 PMthe billingx277Jul 22, 2013 2:00 PMNo comment278Jul 22, 2013 1:11 PMThe BillingMicklefield ParkWhitela x279Jul 22, 2013 1:07 PMThe Billing and greenbeltsx280Jul 22, 2013 1:07 PMRawdon Billingx281Jul 22, 2013 12:59 PMRawdon Billing and surrounding fi x282Jul 22, 2013 12:59 PMRawdon Billing and surrounding areaA x283Jul 22, 2013 12:51 PMThe Billing and surrounding areaA x284Jul 22, 2013 12:50 PM2: the billing3: land east of Layton x285Jul 22, 2013 12:46 PMany greenfield and greenbelt sites286Jul 22, 2013 12:45 PMall greenfield and greenbelt sites287Jul 22, 2013 12:45 PMall greenfield and greenbelt sites288Jul 22, 2013 12:45 PMall greenfield and greenbelt sites289Jul 22, 2013 12:45 PMAll greenfield and greenbelt sites289Jul 22, 2013 12:38 PMAll290Jul 22, 2013 12:34 PMAll291Jul 22, 2013 12:34 PMAll areas! As the existing roads and s			
274Jul 22, 2013 2:13 PM Jul 22, 2013 2:07 PMrawdon billing and surrounding x Its essential that we maintain some g 276276Jul 22, 2013 2:02 PM Jul 22, 2013 2:00 PMNo comment278Jul 22, 2013 1:00 PM Jul 22, 2013 1:11 PM Jul 22, 2013 1:07 PM The Billing Micklefield ParkWhitela x 279The Billing Micklefield ParkWhitela x x 280280Jul 22, 2013 1:07 PM Jul 22, 2013 1:07 PM Jul 22, 2013 1:07 PM The Billing and greenbelts Rawdon Billing xx x x x 281281Jul 22, 2013 1:04 PM Jul 22, 2013 1:259 PM Rawdon Billing and surrounding fi x 282x Jul 22, 2013 1:259 PM Rawdon Billing and surrounding areaA x 2: the billing 3: land east of Layton x any greenfield and greenbelt sites all 22, 2013 12:42 PM Rawdon Billing area as its a site o x 288289Jul 22, 2013 12:38 PM All290Jul 22, 2013 12:34 PM All areas! As the existing roads and s			
275Jul 22, 2013 2:07 PMIts essential that we maintain some g276Jul 22, 2013 2:02 PMIts essential that we maintain some g277Jul 22, 2013 2:00 PMNo comment278Jul 22, 2013 1:11 PMThe BillingMicklefield ParkWhitela x279Jul 22, 2013 1:07 PMThe Billing and greenbelts280Jul 22, 2013 1:259 PMRawdon Billing281Jul 22, 2013 12:59 PMRawdon Billing and surrounding fi x282Jul 22, 2013 12:59 PMRawdon Billing and surrounding areaA x283Jul 22, 2013 12:50 PMThe Billing and surrounding areaA x284Jul 22, 2013 12:50 PMThe Billing 3: land east of Layton x285Jul 22, 2013 12:45 PMany greenfield and greenbelt sites286Jul 22, 2013 12:42 PMRawdon Billing area as its a site o x288Jul 22, 2013 12:32 PMRawdon Billing for the people to w x289Jul 22, 2013 12:38 PMAll290Jul 22, 2013 12:34 PMAll areas! As the existing roads and s		-	•
276Jul 22, 2013 2:02 PMthe billingx277Jul 22, 2013 2:00 PMNo comment278Jul 22, 2013 1:11 PMThe BillingMicklefield ParkWhitela x279Jul 22, 2013 1:07 PMThe Billing and greenbeltsx280Jul 22, 2013 1:04 PMRawdon Billingx281Jul 22, 2013 12:59 PMRawdon Billing and surrounding fi x282Jul 22, 2013 12:54 PMRawdon Billingx283Jul 22, 2013 12:51 PMThe Billing and surrounding areaA x284Jul 22, 2013 12:50 PM2: the billing3: land east of Layton x285Jul 22, 2013 12:46 PMany greenfield and greenbelt sites286Jul 22, 2013 12:45 PMall greenfield aspecially Rawdon Ex287Jul 22, 2013 12:42 PMRawdon Billing for the people to w x289Jul 22, 2013 12:38 PMAll290Jul 22, 2013 12:34 PMAll291Jul 22, 2013 12:34 PMAll areas! As the existing roads and s			
277Jul 22, 2013 2:00 PMNo comment278Jul 22, 2013 1:11 PMThe BillingMicklefield ParkWhitelax279Jul 22, 2013 1:07 PMThe Billing and greenbeltsx280Jul 22, 2013 1:04 PMRawdon Billingx281Jul 22, 2013 12:59 PMRawdon Billing and surrounding fi x282Jul 22, 2013 12:54 PMRawdon Billingx283Jul 22, 2013 12:51 PMThe Billing and surrounding areaA x284Jul 22, 2013 12:50 PM2: the billing3: land east of Layton x285Jul 22, 2013 12:46 PMany greenfield and greenbelt sites286Jul 22, 2013 12:45 PMall greenfield aspecially Rawdon Ex287Jul 22, 2013 12:42 PMRawdon Billing for the people to x x289Jul 22, 2013 12:38 PMAll290Jul 22, 2013 12:34 PMAll291Jul 22, 2013 12:34 PMAll areas! As the existing roads and s			•
278Jul 22, 2013 1:11 PMThe BillingMicklefield ParkWhitelax279Jul 22, 2013 1:07 PMThe Billing and greenbeltsx280Jul 22, 2013 1:04 PMRawdon Billingx281Jul 22, 2013 12:59 PMRawdon Billing and surrounding fi x282Jul 22, 2013 12:54 PMRawdon Billingx283Jul 22, 2013 12:51 PMThe Billing and surrounding areaA x284Jul 22, 2013 12:50 PM2: the billing3: land east of Layton x285Jul 22, 2013 12:46 PMany greenfield and greenbelt sites286Jul 22, 2013 12:45 PMall greenfield aspecially Rawdon E x287Jul 22, 2013 12:42 PMRawdon Billing area as its a site o x288Jul 22, 2013 12:38 PMAll290Jul 22, 2013 12:38 PMAll291Jul 22, 2013 12:34 PMAll areas! As the existing roads and s			
279Jul 22, 2013 1:07 PMThe Billing and greenbeltsx280Jul 22, 2013 1:04 PMRawdon Billingx281Jul 22, 2013 12:59 PMRawdon Billing and surrounding fi x282Jul 22, 2013 12:54 PMRawdon Billingx283Jul 22, 2013 12:51 PMThe Billing and surrounding areaA x284Jul 22, 2013 12:50 PM2: the billing3: land east of Layton x285Jul 22, 2013 12:50 PM2: the billing3: land east of Layton x286Jul 22, 2013 12:46 PMany greenfield and greenbelt sites286Jul 22, 2013 12:42 PMRawdon Billing area as its a site o x287Jul 22, 2013 12:42 PMRawdon Billing for the people to w x289Jul 22, 2013 12:38 PMAll290Jul 22, 2013 12:34 PMAll areas! As the existing roads and s		•	
280Jul 22, 2013 1:04 PMRawdon Billingx281Jul 22, 2013 12:59 PMRawdon Billing and surrounding fi x282Jul 22, 2013 12:54 PMRawdon Billingx283Jul 22, 2013 12:51 PMThe Billing and surrounding areaA x284Jul 22, 2013 12:50 PM2: the billing3: land east of Layton x285Jul 22, 2013 12:46 PMany greenfield and greenbelt sites286Jul 22, 2013 12:45 PMall greenfield aspecially Rawdon Ex287Jul 22, 2013 12:42 PMRawdon Billing area as its a site o x288Jul 22, 2013 12:42 PMRawdon Billing for the people to w x289Jul 22, 2013 12:38 PMAll290Jul 22, 2013 12:34 PMAll areas! As the existing roads and s		-	•
281Jul 22, 2013 12:59 PMRawdon Billing and surrounding fi x282Jul 22, 2013 12:54 PMRawdon Billingx283Jul 22, 2013 12:51 PMThe Billing and surrounding areaA x284Jul 22, 2013 12:50 PM2: the billing3: land east of Layton x285Jul 22, 2013 12:46 PMany greenfield and greenbelt sites286Jul 22, 2013 12:45 PMall greenfield aspecially Rawdon E x287Jul 22, 2013 12:42 PMRawdon Billing area as its a site o x288Jul 22, 2013 12:42 PMRawdon Billing for the people to w x289Jul 22, 2013 12:38 PMAll290Jul 22, 2013 12:34 PMAll areas! As the existing roads and s		-	
282Jul 22, 2013 12:54 PMRawdon Billingx283Jul 22, 2013 12:51 PMThe Billing and surrounding areaA x284Jul 22, 2013 12:50 PM2: the billing3: land east of Layton x285Jul 22, 2013 12:46 PMany greenfield and greenbelt sites286Jul 22, 2013 12:45 PMall greenfield aspecially Rawdon E x287Jul 22, 2013 12:42 PMRawdon Billing area as its a site o x288Jul 22, 2013 12:42 PMRawdon Billing for the people to w x289Jul 22, 2013 12:38 PMAll290Jul 22, 2013 12:34 PMAll areas! As the existing roads and s		•	<b>v</b>
283Jul 22, 2013 12:51 PMThe Billing and surrounding areaA x284Jul 22, 2013 12:50 PM2: the billing3: land east of Layton x285Jul 22, 2013 12:46 PMany greenfield and greenbelt sites286Jul 22, 2013 12:45 PMall greenfield aspecially Rawdon E x287Jul 22, 2013 12:42 PMRawdon Billing area as its a site o x288Jul 22, 2013 12:42 PMRawdon Billing for the people to w x289Jul 22, 2013 12:38 PMAll290Jul 22, 2013 12:38 PMAll areas! As the existing roads and s291Jul 22, 2013 12:34 PMAll areas! As the existing roads and s		•	
284Jul 22, 2013 12:50 PM2: the billing3: land east of Layton x285Jul 22, 2013 12:46 PMany greenfield and greenbelt sites286Jul 22, 2013 12:45 PMall greenfield aspecially Rawdon E x287Jul 22, 2013 12:42 PMRawdon Billing area as its a site o x288Jul 22, 2013 12:42 PMRawdon Billing for the people to w x289Jul 22, 2013 12:38 PMAll290Jul 22, 2013 12:38 PMdefinitely the Billings site, it is full x291Jul 22, 2013 12:34 PMAll areas! As the existing roads and s		•	÷
285Jul 22, 2013 12:46 PM any greenfield and greenbelt sites286Jul 22, 2013 12:45 PM all greenfield aspecially Rawdon Ex287Jul 22, 2013 12:42 PM Rawdon Billing area as its a site o x288Jul 22, 2013 12:42 PM Rawdon Billing for the people to w x289Jul 22, 2013 12:38 PM All290Jul 22, 2013 12:38 PM definitely the Billings site, it is full x291Jul 22, 2013 12:34 PM All areas! As the existing roads and s			
286Jul 22, 2013 12:45 PM all greenfield aspecially Rawdon Ex287Jul 22, 2013 12:42 PM Rawdon Billing area as its a site o x288Jul 22, 2013 12:42 PM Rawdon Billing for the people to w x289Jul 22, 2013 12:38 PM All290Jul 22, 2013 12:38 PM definitely the Billings site, it is full x291Jul 22, 2013 12:34 PM All areas! As the existing roads and s		•	<b>v</b> ,
287       Jul 22, 2013 12:42 PM Rawdon Billing area as its a site o x         288       Jul 22, 2013 12:42 PM Rawdon Billing for the people to w x         289       Jul 22, 2013 12:38 PM All         290       Jul 22, 2013 12:38 PM definitely the Billings site, it is full x         291       Jul 22, 2013 12:34 PM All areas! As the existing roads and s		•	, .
288         Jul 22, 2013 12:42 PM Rawdon Billing for the people to w x           289         Jul 22, 2013 12:38 PM All           290         Jul 22, 2013 12:38 PM definitely the Billings site, it is full x           291         Jul 22, 2013 12:34 PM All areas! As the existing roads and s		-	•
289         Jul 22, 2013 12:38 PM All           290         Jul 22, 2013 12:38 PM definitely the Billings site, it is full x           291         Jul 22, 2013 12:34 PM All areas! As the existing roads and s			-
290Jul 22, 2013 12:38 PM definitely the Billings site, it is full x291Jul 22, 2013 12:34 PM All areas! As the existing roads and s			- · ·
291 Jul 22, 2013 12:34 PM All areas! As the existing roads and s			
			· · ·
	292		-
292         Jul 22, 2013 12:33 PM all of the billing         x           293         Jul 22, 2013 12:31 PM 1. Billing2. East of Layton lane, thix			-
293 Jul 22, 2013 12:31 PM T. BillingQuaker Lane triangle or x			· ·
295 Jul 22, 2013 12:25 PM the billing, PAS land, Cragg Wood x			
	296		
	200	001 22, 2010 12.21 FIV	

297	Jul 22, 2013 12:20 PM	the billing x
298	Jul 22, 2013 12:19 PM	green belt
299	Jul 22, 2013 12:18 PM	Rawdon Billing x
300	Jul 22, 2013 12:17 PM	rawdon billing x
301	Jul 22, 2013 12:17 PM	any green space
302	Jul 22, 2013 12:16 PM	I believe Rawdon Billing and Laytex
303	Jul 22, 2013 12:14 PM	Billing - communal leisure area x
304	Jul 22, 2013 12:12 PM	Rawdon billing x
305	Jul 22, 2013 12:12 PM	rawdon billing x
306	Jul 22, 2013 12:08 PM	Rawdon Billing x
307	Jul 22, 2013 12:06 PM	billing x
308	Jul 22, 2013 12:06 PM	Land adjacent x
309	•	the green, the billing and all parks x
310	-	yes all land surrounding the Billing x
311	Jul 22, 2013 12:00 PM	
312	-	no2 - greenbelt - transform green fields into building
313	Jul 22, 2013 11:57 AM	
314	-	The Billing - part of Rawdon's cha x
315	Jul 22, 2013 11:55 AM	
316		Rawdon Billing- it would be crimin x
317		Rawdon billings and surrounding x
318	Jul 22, 2013 11:52 AM	
319		All sites should be protected.Enough traffic on A65
320	Jul 22, 2013 11:49 AM	
321	•	The Billing - it serves as a noise b x
322	Jul 22, 2013 11:47 AM	-
323	•	more protection for greenbelt, the x
324		The BillingCragg Wood x
325		Billing Hill no 2 on map x
326		any and all greenfield sites
327	Jul 22, 2013 11:34 AM	
328	-	The Billing and fields surrounding x
329		Rawdon Billing, Rawdon Littlemoc x
330	-	Canada RoadRawdon Billing x
331		Yes 1 & 2 Rawdon Billing x
332	Jul 22, 2013 11:25 AM	
333		Rawdon Billing, Craig wood nurse x
334		Canada Road, Rawdon Billing x
335	Jul 22, 2013 11:20 AM	
336		all - existing prices would plummet
337	Jul 22, 2013 11:19 AM	• • •
338	Jul 22, 2013 11:17 AM	5
339		All sites in Rawdon should be protected from buildin
340	Jul 22, 2013 11:15 AM	
341	•	All current green field sites
342	Jul 22, 2013 11:13 AM	-
343	-	Billing, land east of Layton lane, Kx
344		all greenbelt if possible
345	Jul 22, 2013 11:08 AM	•
346	Jul 22, 2013 11:06 AM	
347	Jul 22, 2013 11:05 AM	•
348	Jul 22, 2013 11:04 AM	•
349	Jul 22, 2013 11:03 AM	•
350	-	All but especially the Billing x
351	Jul 22, 2013 10:59 AM	
352	Jul 22, 2013 10:58 AM	•

353	Jul 22, 2013 10:54 AM	
354		greenbelt - what is the point of greenbelt if you con:
355	Jul 22, 2013 10:48 AM	
356	Jul 22, 2013 10:46 AM	Billing as a local beauty spot. Pas x
357	Jul 22, 2013 10:44 AM	yes - letter explains what must not be developed int
358	Jul 22, 2013 10:39 AM	The billing x
359	Jul 22, 2013 10:39 AM	PAS landThe Billing x
360	Jul 22, 2013 10:37 AM	The Billing x
361	Jul 22, 2013 10:35 AM	-
362	Jul 22, 2013 10:35 AM	Cragg WoodBillingFarmland x
363	Jul 22, 2013 10:34 AM	no
364		all sites except those tat improve the area
365		yes - all greenfield sites should bex
366		everywhere else not covered already apart from a fe
367		sites 2 and 3 form a direct greenw x
368	Jul 22, 2013 10:25 AM	5
369	Jul 22, 2013 10:23 AM	
370		Rawdon BillingThe field behind oux
371	Jul 22, 2013 10:20 AM	
372	Jul 22, 2013 10:18 AM	U U U U U U U U U U U U U U U U U U U
373		Rawdon BillingCragg Wood Nursex
374		the BillingLow green - field opposi x
375	Jul 22, 2013 10:13 AM	•
376		Billing hill and surrounding fields, x
377		Rawdon Billing - it's the only greerx
378	Jul 22, 2013 10:07 AM	•
379		Sites 6 & 7 as previously set out
380	-	The area surrounding the Billing c x
381 382		All of it! We moved here because there are areas of
383	Jul 22, 2013 9:49 AM	The Billing x yes the green belt, woodland and country lanes tha
384	Jul 22, 2013 9:46 AM	
385		if you decide to build on Rawdon Ex
386	Jul 22, 2013 9:40 AM	-
387	-	Rawdon BillingKnott Lane x
388	-	All the natural woodland & green fields
389	-	The billingGreen belt between raw x
390		Rawdon Billing should never ever x
391	Jul 22, 2013 9:24 AM	
392	Jul 22, 2013 9:22 AM	-
393	Jul 22, 2013 9:18 AM	5
394	-	All sites mentioned. particularly bi x
395	-	the billing, Layton lane, knott lane x
396	-	Rawdon billing and its access at Cx
397	•	1. the billing2. Layton lane3. land x
398	-	the biling site, garth's farm, red be x
399	Jul 22, 2013 7:49 AM	
400	Jul 22, 2013 7:47 AM	Rawdon BillingLand east of Laytox
401		the billing, penny's field on A65, cIx
402	Jul 19, 2013 2:41 PM	
403		The billing is a local Beauty spot ax
404	Jul 19, 2013 2:32 PM	round the back of the Billing Lake x
405		fields to the right of Apperley lane x
406	Jul 19, 2013 2:25 PM	all of them
407	Jul 19, 2013 2:22 PM	the billing x
408	Jul 19, 2013 1:56 PM	Rawdon billingPAS Land Canada x

409	Jul 19, 2013 1:53 PM	
410	Jul 19, 2013 1:51 PM	All of RawdonRawdon needs no further housing
411	Jul 19, 2013 1:48 PM	All sites
412	Jul 19, 2013 1:46 PM	The Billing x
413	Jul 19, 2013 1:31 PM	Greenbelt/ conservation areas
414	Jul 18, 2013 4:14 PM	Billing, fields opposite craggwood x
415	Jul 18, 2013 4:08 PM	sites 1 to 7 inclusive plus all other x
416	Jul 18, 2013 3:57 PM	PAS land, Canada road, rawdon t x
417	Jul 18, 2013 3:53 PM	the Billing/greenbelt x
418	Jul 18, 2013 3:51 PM	Billing & PAS land at top of Canada Road
419	Jul 18, 2013 3:46 PM	The Billing x
420	Jul 18, 2013 3:37 PM	All sites
421	Jul 18, 2013 12:05 PM	ALL green belt and green sites - in particular 1221
422	Jul 18, 2013 11:08 AM	All sites should be protected
423	Jul 12, 2013 11:55 AM	The BillingSites to East & West of x
424	Jul 12, 2013 8:41 AM	all of them
425	Jul 12, 2013 8:37 AM	Yes maap ref 2, 3 x
426	Jul 11, 2013 9:47 AM	all around the Billing and by peasex
427	Jul 11, 2013 9:40 AM	yes - sites 2, 3, 6 and 7 x
428	Jul 11, 2013 8:54 AM	the Billings should be protected x
429	Jul 10, 2013 2:24 PM	
430	Jul 9, 2013 8:39 PM	Green belt should be protected at all cost. Surely tc
431	Jul 9, 2013 4:50 PM	Greenbelt should be protected - and not re-defined
432	Jul 8, 2013 8:49 PM	Sites that are currently Green belt should be protec
433	Jul 3, 2013 8:48 AM	The Billing x
434	Jul 2, 2013 7:20 PM	Yes, all Green field sites
435	Jul 2, 2013 3:16 PM	Greenfield and greenbelt areas-without these Rawc
436	Jun 27, 2013 10:44 AM	1. The Rawdon billing and adjoinin x
437	Jun 27, 2013 7:30 AM	Rawdon Billing x
438	Jun 26, 2013 12:28 PM	Billinglvy HouseLayton Lane x
439	Jun 23, 2013 8:34 PM	The Billing area x
440	Jun 23, 2013 8:21 PM	The billing- leave us some green sx
441	Jun 22, 2013 8:37 PM	Fields.We dont have many left

290

9. Are there any sites which you think could improve Rawdon by being developed?

Answer Options	Response Count
	322
answered question	322
skipped question	164

Number	Response Date		Response Text Categories
	1	Jul 25, 2013 7:08 PM	no
	2	Jul 25, 2013 7:05 PM	development at Sandoz site - large site mixed hous
	3	Jul 25, 2013 7:02 PM	NO
	4	Jul 25, 2013 6:58 PM	no
	5	Jul 25, 2013 6:55 PM	do not know of any suitable for improvement
	6	Jul 25, 2013 6:50 PM	cant think of any except perhaps riverside mills
	7	Jul 25, 2013 6:43 PM	fields of a65 to right hand side going into leeds
	8	Jul 25, 2013 6:29 PM	any brownfield sitesdisused commercial sites
	9	Jul 25, 2013 6:24 PM	riverside mills and cragg wood nurseries only two p
	10	Jul 25, 2013 6:09 PM	no
	11	Jul 25, 2013 6:06 PM	Naylors factory site on green lane?why doesn't the

12	Jul 25, 2013 5:57 PM could new housing be built within walking distance
13	Jul 25, 2013 5:51 PM any ex industrial or brownfield; or change of use site
14	Jul 25, 2013 5:45 PM no
15	Jul 25, 2013 5:40 PM   am not especially keen to see large scale develop
16	Jul 25, 2013 4:57 PM no
17	Jul 25, 2013 4:54 PM no
18	Jul 25, 2013 4:49 PM no
19	Jul 25, 2013 4:45 PM no - would not be an improvement
20	Jul 25, 2013 3:46 PM no
21	Jul 25, 2013 3:43 PM current brown fields
22	Jul 25, 2013 3:39 PM it is full now
23 24	Jul 25, 2013 3:30 PM no Jul 25, 2013 3:23 PM no
24 25	Jul 25, 2013 3:09 PM no rawdon is pretty much at capacity it should now
26	Jul 25, 2013 3:03 PM former naylor jennings site, green lane
27	Jul 25, 2013 2:59 PM none at all
28	Jul 25, 2013 2:57 PM no
29	Jul 25, 2013 2:51 PM 9
30	Jul 25, 2013 2:46 PM The land by jubilee hall - a more local park for child
31	Jul 25, 2013 2:17 PM I would suggest the Naylor Jennings mill site would
32	Jul 25, 2013 1:41 PM ?
33	Jul 25, 2013 12:25 PM no
34	Jul 25, 2013 12:05 PM over lane
35	Jul 25, 2013 12:03 PM no's 1, 5, 8 and 9
36	Jul 25, 2013 10:40 AM no
37	Jul 25, 2013 10:05 AM Naylor Jennings site is fast becoming an eyesore d
38	Jul 25, 2013 9:51 AM n/a
39	Jul 25, 2013 9:41 AM no
40	Jul 25, 2013 9:34 AM no
41	Jul 25, 2013 9:29 AM Sandoz site & similar
42	Jul 25, 2013 9:28 AM not that I know of
43	Jul 25, 2013 9:22 AM no
44	Jul 25, 2013 9:14 AM Yeadon
45	Jul 25, 2013 9:11 AM none
46	Jul 25, 2013 9:09 AM no
47	Jul 24, 2013 2:51 PM no
48	Jul 24, 2013 2:44 PM none
49	Jul 24, 2013 2:31 PM existing buildings which need modernising/develop
50	Jul 24, 2013 2:23 PM I don't know of any
51	Jul 24, 2013 2:07 PM none
52	Jul 24, 2013 2:02 PM some of the smaller sites may help improve section
53	Jul 24, 2013 1:45 PM east & west knott lane
54	Jul 24, 2013 1:43 PM no
55	Jul 24, 2013 1:38 PM Airedale site redevelopment for mixed use
56	Jul 24, 2013 1:34 PM old factory/mill sites already built on
57	Jul 24, 2013 1:33 PM No I would prefer no building we moved here liking
58	Jul 24, 2013 1:33 PM no
59	Jul 24, 2013 1:32 PM no
60	Jul 24, 2013 1:30 PM no
61	Jul 24, 2013 1:29 PM no
62 62	Jul 24, 2013 1:28 PM no
63 64	Jul 24, 2013 1:28 PM LS19/LS20 is overdeveloped already.Schools and r
64 65	Jul 24, 2013 1:22 PM no
65 66	Jul 24, 2013 1:21 PM No
66 67	Jul 24, 2013 1:20 PM no
07	Jul 24, 2013 1:19 PM no

68	•	
69	Jul 24, 2013 1:13 PM no	
70	Jul 24, 2013 1:11 PM no - othe	er than some brownfield sites
71	Jul 24, 2013 1:10 PM no	
72	Jul 24, 2013 1:10 PM none	
73	Jul 24, 2013 1:08 PM No beca	use any development will further increase t
74		
75	•	
76	•	
77	•	
78	•	
79	-	
80	•	
81	Jul 24, 2013 12:56 PM none of i	t
82		
83		
84		
85		and a space
86		leeus space
87		
88	-	and groop appage
	•	•
89		lops to be converted to housing
90 01	-	
91	Jul 24, 2013 12:42 PM no	
92 02	-	ad and neular innuines
93		ba and naylor jennings
94	•	awara of
95 06		
96 07	-	-
97		Dariverside mills
98		
99		
100		anne mhat is prepared for the other sites by
101		sure what is proposed for the other sites bu
102		
103	Jul 24, 2013 10:50 AM No	
104	Jul 24, 2013 10:46 AM None	
105		
106		
107		
108		State Auto
109		ennings Mill
110	· · · · · · · · · · · · · · · · · · ·	
111	· · · · · · · · · · · · · · · · · · ·	
112		
113		
114	· · · · · · · · · · · · · · · · · · ·	
115		
116	· · · · · · · · · · · · · · · · · · ·	nenaylor jennings
117		
118	· · · · · · · · · · · · · · · · · · ·	Id sites which remain undeveloped for long
119		velopments would not improve Rawdon
120	•	
121	Jul 24, 2013 9:39 AM no	
122	•	•
123	Jul 24, 2013 9:37 AM No the ir	frastructure isn't coping now with all the ex

124	•	no over developed and grid locked already
125		High quality housing will bring nice people into the a
126	Jul 24, 2013 9:24 AM	
127	Jul 24, 2013 9:23 AM	
128	Jul 24, 2013 9:18 AM	
129	Jul 24, 2013 9:15 AM	
130	Jul 24, 2013 9:10 AM	
131	Jul 24, 2013 8:57 AM	
132	Jul 23, 2013 3:39 PM	
133	•	none except brownfields
134	Jul 23, 2013 3:34 PM	
135		again small unobtrusive plots
136	Jul 23, 2013 3:18 PM	
137	Jul 23, 2013 1:37 PM	
138	Jul 23, 2013 1:28 PM	
139	•	no local transport links must be improved first
140	Jul 23, 2013 1:16 PM	
141		akk development should be kept to a minimum
142	Jul 23, 2013 12:27 PM	
143	Jul 23, 2013 12:26 PM	
144		lower knott lane (6,7) industrial sites in yeadon
145	Jul 23, 2013 12:08 PM	
146	-	by proposed train station on apperley lane
147	Jul 23, 2013 12:01 PM	
148	Jul 23, 2013 11:20 AM	
149	Jul 23, 2013 11:19 AM	
150	Jul 23, 2013 11:17 AM	
151	Jul 23, 2013 11:15 AM	
152	Jul 23, 2013 11:10 AM	
153	Jul 23, 2013 11:07 AM	
154	-	no over crowded as it is derelict areas of leeds shou
155	Jul 23, 2013 10:44 AM	
156	Jul 23, 2013 10:42 AM	
157		any additional housing will create more traffic and to
158	Jul 23, 2013 10:24 AM	
159	Jul 23, 2013 10:22 AM	5
160	Jul 23, 2013 10:20 AM	
161		no (unless the airport is closed so brownfield releas
162	Jul 23, 2013 10:11 AM	
163		rawdon should not be developed further
164	Jul 23, 2013 9:11 AM	
165	Jul 23, 2013 9:09 AM	
166	Jul 23, 2013 9:05 AM	
167	Jul 23, 2013 9:00 AM	
168	Jul 23, 2013 8:56 AM	
169	Jul 23, 2013 8:53 AM	
170	Jul 23, 2013 8:49 AM	
171		no but sites 4, 9 would be least disruptive to commu
172		possibly to the northern side of the airport
173		Jennings Mill - but not necessarily residential
174		no - but we have to accept that to expect no develop
175		land either side of knott laneNaylor Jennings site - (
176		east and west of knott laneCragg Wood Nurseries
177	Jul 22, 2013 3:17 PM	
178		the library at micklefield park
179	Jul 22, 2013 3:09 PM	ΠU

180	) Jul 22, 2013 3:07 PM no	
181	Jul 22, 2013 3:05 PM no	
182	2 Jul 22, 2013 2:55 PM small fill in s	sites which will not affect existing house
183	3 Jul 22, 2013 2:52 PM land behind	Sconebox at Yeadon Cricket Club
184		
185		
186		
187		
188		
189		
190		
191		
192		
193		
194		nd Canada RoadNo 6 West of Knott Lan
195	•	
196		library at present council owened and
197		
198	•	
199	· · · · · · · · · · · · · · · · · · ·	en's activity park e.g. tennis, turf, footba
200		c levels are already at a very high level
	-	c levels are alleady at a very high level
201		developents is usly and detrimental
202		
203		s already congested
204		
205		Mills and Diverside mills weatfield Vec
206		Mills and Riverside mills, westfield Yea
207		
208		
209		
210		
211		Knott Lane, good site visible from road
212	· ·	MIII Area
213		
214		
215	· ·	
216		
217		
218		
219		
220		ept 1 & 2 would improve Rawdon by be
221		
222		
223		
224		ills
225		
226		
227	· ·	
228	· ·	brough is choc-a-block with traffic every
229		een lane
230		
231		iry sites
232		
233	3 Jul 22, 2013 11:36 AM no	
234	Jul 22, 2013 11:34 AM none	
235	5 Jul 22, 2013 11:34 AM Factory site	on Green LaneSites to south of A65

236	6 Jul 22, 2013 11:32 AM n	ot known
237	· · · · · · · · · · · · · · · · · · ·	lot really but see comments on map ref 4 & 9
238	· · · · · · · · · · · · · · · · · · ·	
239	· · · · · · · · · · · · · · · · · · ·	
240	· · · · · · · · · · · · · · · · · · ·	lo not know
241	Jul 22, 2013 11:20 AM n	10
242	2 Jul 22, 2013 11:20 AM N	lo
243	3 Jul 22, 2013 11:19 AM n	0
244	Jul 22, 2013 11:17 AM R	Rawdon Billing
245	5 Jul 22, 2013 11:16 AM N	lone
246	Jul 22, 2013 11:15 AM s	ites 1, 6 and 7
247	Jul 22, 2013 11:14 AM N	lo, spur to the north west of map ref 5 is my proper
248	Jul 22, 2013 11:09 AM o	pen mind on this
249	Jul 22, 2013 11:08 AM n	10
250	-	
251	-	ot improve, but provide extra green stretch betwee
252	-	
253	-	
254	-	
255		
256	-	
257	-	
258	-	
259		
260	•	es, small/medium sites already surrounded by hou
261		
262	-	
263	-	
263	-	•
265		
265	•	
200	•	to the a65 corridor is already over used with the 'cl
267		
		to the rush hour traffic would become even worse!
269	-	
270	-	
271		
272		
273		
274	•	
275	· · · · · · · · · · · · · · · · · · ·	
276		would say that with limited access a new network
277	•	Current brownfield site - Riverside Mill
278	· · · · · · · · · · · · · · · · · · ·	
279	-	
280		in area of boarded up buildings around the town ha
281	· · · · · · · · · · · · · · · · · · ·	nock down keelham drive and build proper homes
282	-	
283	· · · · · · · · · · · · · · · · · · ·	here are some empty building sites that could be d
284	-	
285	-	vy house/batter lane/riverside mills
286	-	o, I think there should be a focus on the shops and
287	-	
288	-	lone, rawdon is a large enough village as it is with
289	-	he only brownfield site is Cragg Wood nurseries. th
290	•	one what so ever
291	Jul 22, 2013 7:53 AM n	10

292	Jul 22, 2013 7:49 AM no
293	Jul 22, 2013 7:47 AM no definitely not
294	Jul 22, 2013 7:45 AM no
295	Jul 19, 2013 2:32 PM site 9 riverside mills
296	Jul 19, 2013 2:29 PM factory on green lane
297	Jul 19, 2013 1:53 PM Old disused factories, buildings, schools
298	Jul 19, 2013 1:51 PM No
299	Jul 19, 2013 1:48 PM No
300	Jul 19, 2013 1:46 PM None
301	Jul 19, 2013 1:31 PM no
302	Jul 18, 2013 4:14 PM mill site on greenfield lane
303	Jul 18, 2013 4:08 PM no
304	Jul 18, 2013 3:57 PM ZERO
305	Jul 18, 2013 3:53 PM no
306	Jul 18, 2013 3:51 PM no
307	Jul 18, 2013 3:37 PM no
308	Jul 18, 2013 12:05 PM Only the development of brown field sites - if we are
309	Jul 18, 2013 11:08 AM no
310	Jul 12, 2013 11:55 AM None
311	Jul 12, 2013 8:37 AM map ref 1, 4, 5, 6, 7, 8, 9
312	Jul 11, 2013 9:47 AM none
313	Jul 11, 2013 9:40 AM no
314	Jul 9, 2013 8:39 PM Brownfield sites. The Clariant site is a prime exam
315	Jul 9, 2013 4:50 PM Brownfield sites are usually not visually attractive
316	Jul 3, 2013 8:48 AM the crematorium
317	Jul 2, 2013 7:20 PM No. Rawdon is a pleasant place to live which would
318	Jul 2, 2013 3:16 PM Not for more housing-see all above answers.
319	Jun 27, 2013 10:44 AM None
320	Jun 27, 2013 7:30 AM Gaps in building
321	Jun 26, 2013 12:28 PM Green Lane, existing mill siteCanada Road
322	Jun 23, 2013 8:21 PM Not really

10. The map shows several sites on which Leeds City Council is deciding whether to allow or prevent deve housing?

Answer Options	Very suitable for housing	Suitable for housing	Not sure
1. PAS Land, Canada Road	15	95	84
2. Rawdon Billing	3	9	6
3. Land to east of Layton Lane	14	64	82
4. Cragg Wood Nurseries	17	117	109
5. Land adjacent Ivy House	16	111	129
6. Field to west of Knott Lane	15	100	82
7. Field to east of Knott Lane	13	89	88
8. Batter Lane (*)	26	125	89
9. Riverside Mills (*)	37	148	84

11. Sites suitable for alternate use. Please specify the site and possible use.

Response Count
45
swered question 45
,

skipped question

Number	Response Date		Response Text Categories
	1	Jul 25, 2013 7:06 PM	
	2		2: billing: being kept as it is to maintain our country:
	3	Jul 25, 2013 4:46 PM	
	4	Jul 25, 2013 3:40 PM	
	5		what is PAS land? not helpful
	6 7		5. land adjacent to ivy house, coffe shop, butchers,
	7 B		proposals entirely due to the greed of developers - map ref: 2 the billing: excellent and heavily used we
	9		Rawdon Billing could be managed to provide better
1			7, east knott lane, agriculture6, west knott lane, agr
1			map ref:9 Riverside MIIIs: industry (this area seems
1			same on you for consulting 8+9 after planning grant
1			5 ivy house7 light industry
1			crag wood, nature reserve
1			crops and livestock as presently used
1		Jul 24, 2013 12:23 PM	
1	7		Riverside Mills - Provision of other facilities adjacer
1	8	Jul 24, 2013 10:29 AM	
1	9	Jul 24, 2013 9:39 AM	5, ivy house, access issues
2	0	Jul 23, 2013 1:29 PM	
2	1	Jul 23, 2013 10:46 AM	4 crag wood add ot conservation area
2		Jul 23, 2013 10:44 AM	•
2		Jul 23, 2013 10:17 AM	there is plenty of brownfield land in leeds city centre
2		Jul 22, 2013 3:05 PM	
2		Jul 22, 2013 2:44 PM	•
2			Field to west of Knott Lane - commercial industrial ι
2			PAS land - parking to help Canada Road residents.
2			map ref 9 : riverside: employment use
2			9 Riverside mills industrial
3		-	Batter Lane - Allotments
3 3			PAS Land - playing field Riverside Mills - café/boating/river cruisesCragg W
3		-	5, land adjacent to ivy house. none site is land lock
3		-	2: Billing: Green belt3 Layton Lane: greenbelt
3			Canada Road to Bayton Lane one parallel road to e
3		-	site 2 Rawdon billing, farming and recreational
3		-	Map ref 10: micklefield lane: dog walkers area to ke
3		-	thank you for asking us anywayfields need to be pro
3			field behind Ivy House, map incorrect, there is no a
4		-	Rawdon needs no further housing
4		•	Leeds city centre - brown site near station/by canal
4		-	Riverside Mills suitable for Science/Nature Reserve
4	3	-	try and keep the greenbelt sites
4	4	Jul 9, 2013 8:48 PM	n/a
4	5	Jun 23, 2013 8:24 PM	Rawdon billing to be protected as greenfield site for

12. Are there any sites which you think are not suitable f	or housing but			
which would benefit from employment use?				
	Response			

Answer Options	Response Count
	185

				_
		answered question	185	
		skipped question	301	
Number	Response Date		Response Text	Categories
	1	Jul 25, 2013 6:55 PM	do not know of a	ny
	2	Jul 25, 2013 6:51 PM	cant think of any	
	3	Jul 25, 2013 6:44 PM	no	
	4	Jul 25, 2013 6:24 PM	no	
	5	Jul 25, 2013 6:09 PM	no	
	6	Jul 25, 2013 5:45 PM	none left	
	7	Jul 25, 2013 4:57 PM	no	
	8	Jul 25, 2013 4:55 PM	no	
	9	Jul 25, 2013 3:40 PM		
1	0	Jul 25, 2013 3:23 PM		ns too severe
1	1	Jul 25, 2013 3:03 PM		
	2	Jul 25, 2013 3:00 PM		
	3	Jul 25, 2013 1:41 PM		
	4	Jul 25, 2013 9:51 AM		
	15	Jul 25, 2013 9:34 AM		
	6	Jul 25, 2013 9:30 AM		
	17	Jul 25, 2013 9:22 AM		
	8	Jul 25, 2013 9:10 AM		
	9	Jul 24, 2013 2:44 PM		
	20	-		h council doing to protect gree
	21	Jul 24, 2013 1:43 PM		5 1 5
2	22	Jul 24, 2013 1:39 PM		ublic amenities
2	23	Jul 24, 2013 1:33 PM		
2	24	Jul 24, 2013 1:32 PM	no	
2	25	Jul 24, 2013 1:31 PM	no	
2	26	Jul 24, 2013 1:20 PM	no	
2	27	Jul 24, 2013 1:10 PM	no	
2	28	Jul 24, 2013 1:09 PM	green lane naylo	or jennings
2	29	Jul 24, 2013 1:08 PM	Not aware of any	/
3	30	Jul 24, 2013 1:07 PM		
	31	Jul 24, 2013 1:06 PM		
	32	Jul 24, 2013 1:02 PM		
	33	Jul 24, 2013 12:51 PM		
	34	Jul 24, 2013 12:50 PM		165 for a supermarket
	35	Jul 24, 2013 12:49 PM		
	36	Jul 24, 2013 12:46 PM		ngested already
	37	Jul 24, 2013 12:42 PM		
	38	Jul 24, 2013 12:40 PM	-	in the area
	39	Jul 24, 2013 12:35 PM		
	10	Jul 24, 2013 12:30 PM		
	11	Jul 24, 2013 12:19 PM		
	2	-		vould probably be better for inc
	13	Jul 24, 2013 10:54 AM		
	14	Jul 24, 2013 10:46 AM		
	15	Jul 24, 2013 10:44 AM		
	16	Jul 24, 2013 10:44 AM		
	17	Jul 24, 2013 10:39 AM		
	18	Jul 24, 2013 10:39 AM	no	
4	19	Jul 24, 2013 10:36 AM	<b>Riverside Mills</b>	
	50	Jul 24, 2013 10:33 AM		
5	51	Jul 24, 2013 10:29 AM	don't know	

52	Jul 24, 2013 10:26 AM No	
53	Jul 24, 2013 10:08 AM No	
54	Jul 24, 2013 10:03 AM No	
55		vould worsen road transport problems
56		
57		Green Lane Dyeworks Site (Rawdon/Yeadon Bo
58	Jul 24, 2013 9:38 AM no r	•
59	· · · · · · · · · · · · · · · · · · ·	sure
60	Jul 24, 2013 9:24 AM no	
61	Jul 24, 2013 9:23 AM no	
62	Jul 24, 2013 9:18 AM No	
63	Jul 24, 2013 9:13 AM No	
64		re are several empty shops
65	Jul 24, 2013 9:07 AM The	re are too many recent developments resulting
66	Jul 23, 2013 3:39 PM don	t know
67	Jul 23, 2013 3:37 PM no	
68	Jul 23, 2013 3:35 PM no	
69	Jul 23, 2013 3:25 PM non	e
70	Jul 23, 2013 3:18 PM no	
71	Jul 23, 2013 12:27 PM no	
72	Jul 23, 2013 12:08 PM no	
73	Jul 23, 2013 12:06 PM no k	eep green belt
74	Jul 23, 2013 12:01 PM brow	vnfield sites around airport could be developed
75	Jul 23, 2013 11:20 AM wha	t does this mean
76	Jul 23, 2013 11:10 AM no	
77	Jul 23, 2013 10:57 AM new	road system to access airport from ring road a
78	Jul 23, 2013 10:44 AM no	
79	Jul 23, 2013 10:24 AM no	
80	Jul 23, 2013 10:17 AM no l	eave Rawdon from further development
81	Jul 23, 2013 9:22 AM no	
82	Jul 23, 2013 9:12 AM no	
83	Jul 23, 2013 9:07 AM Fire	Station site but only with parking
84	Jul 23, 2013 9:05 AM unk	
85	Jul 23, 2013 9:01 AM no	
86	Jul 23, 2013 8:56 AM n/a	
87	Jul 23, 2013 8:47 AM no	
88	Jul 23, 2013 8:43 AM 1 ki	ds play area
89	Jul 22, 2013 3:17 PM no	
90	Jul 22, 2013 3:05 PM no	
91	Jul 22, 2013 2:56 PM site	1: nature reserve headquarters for rawdon billir
92	Jul 22, 2013 2:53 PM no	
93	Jul 22, 2013 2:49 PM no	
94	Jul 22, 2013 2:44 PM no	
95	Jul 22, 2013 2:39 PM no	
96	Jul 22, 2013 2:34 PM no	
97	Jul 22, 2013 2:33 PM no	
98	Jul 22, 2013 2:32 PM non	e
99	Jul 22, 2013 2:28 PM no	
100	Jul 22, 2013 2:17 PM no	
101	· · · · · · · · · · · · · · · · · · ·	II Lane near JCT - technology centre for kids
102	· · · · · · · · · · · · · · · · · · ·	sible joint housing and employment at Riverside
103	Jul 22, 2013 1:00 PM No	,
104		oop man top of Quakers Lane - dangerous
105	Jul 22, 2013 12:50 PM no	
106	-	munity centre/lesiure centre and sports facilites
107	Jul 22, 2013 12:45 PM no	,

10	)8	Jul 22, 2013 12:33 PM	no
10	)9		old dye works on green lane
	10	Jul 22, 2013 12:21 PM	
1.		Jul 22, 2013 12:17 PM	
	12	Jul 22, 2013 12:14 PM	
	13	Jul 22, 2013 12:13 PM	
	14	Jul 22, 2013 12:08 PM	
	15	Jul 22, 2013 12:07 PM	
	16	Jul 22, 2013 12:06 PM	
	17	Jul 22, 2013 12:01 PM	
11	18	Jul 22, 2013 12:00 PM	no
1-	19	Jul 22, 2013 11:56 AM	rawdon is big enough
12	20	Jul 22, 2013 11:53 AM	no
12	21	Jul 22, 2013 11:46 AM	not known
12	22	Jul 22, 2013 11:39 AM	
	23	Jul 22, 2013 11:35 AM	
	24	Jul 22, 2013 11:34 AM	
	25	-	Green Lane (Site of Old Dyeworks)
	26	-	Maybe map ref 4 - Cragg Wood Nurseries
		•	,
	27	Jul 22, 2013 11:25 AM	
	28	Jul 22, 2013 11:23 AM	
	29	Jul 22, 2013 11:20 AM	
	30	Jul 22, 2013 11:20 AM	
13		Jul 22, 2013 11:19 AM	
	32	Jul 22, 2013 11:18 AM	
13	33	Jul 22, 2013 11:16 AM	no
13	34	Jul 22, 2013 11:16 AM	No more houses should be built on any sites in Rav
13	35	Jul 22, 2013 11:15 AM	no
13	36	Jul 22, 2013 11:12 AM	none
13	37	Jul 22, 2013 11:10 AM	not aware of need
13	38	Jul 22, 2013 11:06 AM	not sure
13	39	Jul 22, 2013 11:03 AM	No
14	40	Jul 22, 2013 11:01 AM	
14		Jul 22, 2013 10:56 AM	
	12	Jul 22, 2013 10:55 AM	
	43	Jul 22, 2013 10:54 AM	
	14	Jul 22, 2013 10:49 AM	
	45	Jul 22, 2013 10:39 AM	
	46	Jul 22, 2013 10:36 AM	
	47	Jul 22, 2013 10:29 AM	
	48	Jul 22, 2013 10:28 AM	
	19	Jul 22, 2013 10:24 AM	
	50	Jul 22, 2013 10:24 AM	
		•	
15		Jul 22, 2013 10:19 AM	
	52	Jul 22, 2013 10:16 AM	
	53	Jul 22, 2013 10:13 AM	
	54	Jul 22, 2013 10:07 AM	
	55	Jul 22, 2013 10:07 AM	
	56	Jul 22, 2013 9:54 AM	
	57	-	empty rooms above the shops in rawdon (Harrogate
	58	Jul 22, 2013 9:50 AM	
	59	Jul 22, 2013 9:43 AM	I wouldn't build in Rawdon
16	50	Jul 22, 2013 9:33 AM	no - sorry
16	61	Jul 22, 2013 9:30 AM	No
16	62	Jul 22, 2013 9:27 AM	redevelopment of Micklefield House/ library etc at ra
16	63	Jul 22, 2013 8:13 AM	

164	Jul 22, 2013 8:10 AM	many of the empty warehouse near the airport
165	Jul 22, 2013 7:59 AM	no, loss of flora and fauner
166	Jul 22, 2013 7:53 AM	none
167	Jul 22, 2013 7:50 AM	no
168	Jul 22, 2013 7:48 AM	no
169	Jul 19, 2013 2:22 PM	bayton lane south sideBrown berry lane - (horsforth
170	Jul 19, 2013 1:51 PM	Rawdon needs no further housing
171	Jul 18, 2013 4:14 PM	mill site on greenfield lane
172	Jul 18, 2013 4:08 PM	no
173	Jul 18, 2013 3:57 PM	none
174	Jul 18, 2013 3:38 PM	no
175	Jul 18, 2013 12:07 PM	Green Lane Mills should have been used for local b
176	Jul 18, 2013 11:09 AM	No
177	Jul 12, 2013 11:59 AM	Naylor Jennings off Green Lane
178	Jul 12, 2013 8:42 AM	none
179	Jul 12, 2013 8:38 AM	no
180	Jul 11, 2013 9:47 AM	no
181	Jul 11, 2013 9:41 AM	no
182	Jul 9, 2013 8:48 PM	No
183	Jul 2, 2013 7:21 PM	No
184	Jul 2, 2013 3:16 PM	Unsure of the meaning of "employment use"?
185	Jun 23, 2013 8:24 PM	No as we have turned brownfield sites in the area to

## 13. Would you like to receive information on the progress of the Neighbourhood Plan? If yes please fill in your contact details below.

Answer Options	Response Percent	Response Count	
Yes	8.4%	10	
No	91.6%	109	
Email address		10	
an	swered question	11	9
٤	skipped question	36	7

Number	Response Date		Email address	Categories	
	1	Jul 22, 2013 10:47 AM	colin-h@ntlworld	l.com	
	2	Jul 18, 2013 12:07 PM	pehward@thewa	ardfamily.orangehome.co.	uk
	3	Jul 10, 2013 2:25 PM	david.shann@gr	nicon.co.uk	
	4	Jul 9, 2013 8:49 PM	ptrmitten@aol.co	om	
	5	Jul 9, 2013 4:51 PM	douglas_mansio	n@O2.co.uk	
	6	Jul 2, 2013 7:22 PM	jeff.lader@ntlwo	rld.com	
	7	Jul 2, 2013 3:16 PM	kegreenway@ho	otmail.com	
	8	Jun 26, 2013 12:34 PM	gmhindle@yaho	o.co.uk	
	9	Jun 23, 2013 8:25 PM	Mb76@talktalk.r	net	
1	0	Jun 22, 2013 8:45 PM	mandyp@fsmail	.net	

14. For monitoring purposes, please tell us your postcod	е.
Answer Options	Response Count
	459
answered question	459
skipped question	31

Number	Response Date			Response	Text	Categories
1		Jul 25, 2013 7				
2		Jul 25, 2013 7				
3		Jul 25, 2013 7				
4		Jul 25, 2013 6				
5		Jul 25, 2013 6				
6		Jul 25, 2013 6	:51 PM	LS19 6EH		
7		Jul 25, 2013 6				
8		Jul 25, 2013 6				
9		Jul 25, 2013 6				
10		Jul 25, 2013 6				
11		Jul 25, 2013 6				
12		Jul 25, 2013 5				
13		Jul 25, 2013 5				
14		Jul 25, 2013 5				
15		Jul 25, 2013 5	:40 PM	LS19 6AZ		
16		Jul 25, 2013 4	:58 PM	LS19 6BZ		
17		Jul 25, 2013 4				
18		Jul 25, 2013 4				
19		Jul 25, 2013 4				
20		Jul 25, 2013 3		•		
21		Jul 25, 2013 3				
22		Jul 25, 2013 3				
23		Jul 25, 2013 3	:38 PM	ls19 6hb		
24		Jul 25, 2013 3	:31 PM	ls19 6hh		
25		Jul 25, 2013 3	:24 PM	ls19 6sf		
26		Jul 25, 2013 3	:10 PM	bd10 0pr		
27		Jul 25, 2013 3	:04 PM	ls19 6pw		
28		Jul 25, 2013 3	:00 PM	ls19 6jx		
29		Jul 25, 2013 2		•		
30		Jul 25, 2013 2		•		
31		Jul 25, 2013 2				
32		Jul 25, 2013 2				
33		Jul 25, 2013 1				
34		Jul 25, 2013 12				
35		Jul 25, 2013 12				
36		Jul 25, 2013 12				
37		Jul 25, 2013 12				
38		Jul 25, 2013 12				
39		Jul 25, 2013 12				
40		Jul 25, 2013 12				
41		Jul 25, 2013 11				
42		Jul 25, 2013 10		•		
43		Jul 25, 2013 9				
44		Jul 25, 2013 9				
45		Jul 25, 2013 9				
46		Jul 25, 2013 9		•		
47		Jul 25, 2013 9				
48		Jul 25, 2013 9				
49		Jul 25, 2013 9				
50		Jul 25, 2013 9				
51		Jul 25, 2013 9				
52		Jul 25, 2013 9				
53		Jul 25, 2013 9				
54		Jul 25, 2013 9	:11 AM	LS19 6PP		

55	Jul 25, 2013 9:10 AM LS19 6
56	Jul 25, 2013 9:09 AM LS19 6PQ
57	Jul 24, 2013 2:53 PM LS19 6NF
58	Jul 24, 2013 2:51 PM LS19 6JW
59	Jul 24, 2013 2:48 PM LS19 6
60	Jul 24, 2013 2:47 PM LS19 6
61	Jul 24, 2013 2:44 PM LS19 6BT
	· · · · · · · · · · · · · · · · · · ·
62	Jul 24, 2013 2:41 PM LS19 6LW
63	Jul 24, 2013 2:31 PM LS19 6QY
64	Jul 24, 2013 2:25 PM LS19 6AZ
65	Jul 24, 2013 2:08 PM LS19 6DZ
66	Jul 24, 2013 2:04 PM LS19 6NF
67	Jul 24, 2013 1:56 PM LS19 6RD
68	Jul 24, 2013 1:43 PM LS19 6EQ
	-
69	Jul 24, 2013 1:39 PM LS19 6PQ
70	Jul 24, 2013 1:38 PM LS19 6NE
71	Jul 24, 2013 1:36 PM LS19 6RD
72	Jul 24, 2013 1:34 PM Is19 6hx
73	Jul 24, 2013 1:34 PM LS19 6EU
74	Jul 24, 2013 1:33 PM LS19 6QJ
75	Jul 24, 2013 1:32 PM Is19 6jn
76	Jul 24, 2013 1:31 PM LS19 6NE
77	Jul 24, 2013 1:31 PM LS19 6RG
78	<b>Jul 24, 2013 1:31 PM</b> ls19 6jl
79	Jul 24, 2013 1:29 PM LS19 6EU
80	Jul 24, 2013 1:29 PM LS19 6BH
81	Jul 24, 2013 1:28 PM Is19 6de
82	-
	Jul 24, 2013 1:26 PM Is19 6en
83	Jul 24, 2013 1:24 PM LS19 6DZ
84	Jul 24, 2013 1:22 PM LS19 6DD
85	Jul 24, 2013 1:22 PM BD10 0PL
86	Jul 24, 2013 1:21 PM Is18 5rn
87	Jul 24, 2013 1:20 PM LS19 6JW
88	Jul 24, 2013 1:20 PM Is19 6jw
89	Jul 24, 2013 1:18 PM LS19 6LR
90	-
	Jul 24, 2013 1:16 PM ls19 6lp
91	Jul 24, 2013 1:16 PM LS19 6QU
92	Jul 24, 2013 1:15 PM Is19 6hj
93	Jul 24, 2013 1:13 PM LS19 6RN
94	Jul 24, 2013 1:12 PM LS19 6PW
95	Jul 24, 2013 1:11 PM bd10
96	Jul 24, 2013 1:11 PM LS19 6JG
97	Jul 24, 2013 1:10 PM Is19 6ne
98	
	Jul 24, 2013 1:10 PM LS19 6NE
99	Jul 24, 2013 1:09 PM ls19 6
100	Jul 24, 2013 1:09 PM LS19 6RQ
101	Jul 24, 2013 1:07 PM Is19 6Ir
102	Jul 24, 2013 1:06 PM LS19 6LU
103	Jul 24, 2013 1:04 PM Is19 6ne
104	Jul 24, 2013 1:04 PM LS19 6AZ
105	Jul 24, 2013 1:03 PM bd10
106	Jul 24, 2013 1:03 PM LS19 6PN
107	Jul 24, 2013 1:02 PM ls19 6ne
108	Jul 24, 2013 1:00 PM ls19 6dq
109	Jul 24, 2013 1:00 PM LS19 6DG
110	Jul 24, 2013 12:59 PM Is19 6ne

111	Jul 24, 2013 12:58 PM Is19 6bs
112	Jul 24, 2013 12:58 PM BD10 0PP
113	Jul 24, 2013 12:56 PM Is19 6hh
114	Jul 24, 2013 12:55 PM Is19 6dl
115	Jul 24, 2013 12:55 PM LS19 6RN
116	Jul 24, 2013 12:54 PM Is19 6pa
117	Jul 24, 2013 12:53 PM LS19 6EH
118	Jul 24, 2013 12:53 PM Is19 6ph
119	Jul 24, 2013 12:52 PM LS19 6BT
120	Jul 24, 2013 12:51 PM Is19 6nr
121	Jul 24, 2013 12:51 PM LS19 6BA
122	Jul 24, 2013 12:50 PM Is19 6qq
123	Jul 24, 2013 12:49 PM LS19 6
124	Jul 24, 2013 12:47 PM Is19 6sd
125	Jul 24, 2013 12:46 PM Is19 6eq
126	Jul 24, 2013 12:43 PM Is19 6pf
127	Jul 24, 2013 12:42 PM Is19 6nq
128	Jul 24, 2013 12:40 PM Is19 6ef
129	Jul 24, 2013 12:38 PM Is19 6rb
130	Jul 24, 2013 12:36 PM Is19 6pn
131	Jul 24, 2013 12:34 PM ls19 6jj
	Jul 24, 2013 12:31 PM Is19 6ph
132	· · · ·
133	Jul 24, 2013 12:30 PM Is19 6rb
134	Jul 24, 2013 12:28 PM Is19 6jh
135	Jul 24, 2013 12:25 PM Is19 6qg
136	Jul 24, 2013 12:24 PM Is19 6pj
137	Jul 24, 2013 12:21 PM Is19 6pl
138	Jul 24, 2013 12:20 PM Is19 6be
	-
139	Jul 24, 2013 12:19 PM Is19 6jb
140	Jul 24, 2013 12:18 PM Is19 6el
141	Jul 24, 2013 12:15 PM Is19 6pl
142	Jul 24, 2013 11:09 AM LS19 6QQ
143	Jul 24, 2013 11:07 AM LS19 6PQ
144	Jul 24, 2013 11:00 AM LS19 6LG
145	Jul 24, 2013 10:58 AM LS19 6NH
146	
	Jul 24, 2013 10:55 AM LS19 6NT
147	Jul 24, 2013 10:50 AM LS19 6JB
148	Jul 24, 2013 10:47 AM LS19 6PH
149	Jul 24, 2013 10:44 AM Is19 6jn
150	Jul 24, 2013 10:44 AM LS19 6JN
151	Jul 24, 2013 10:42 AM Is19 6rg
152	Jul 24, 2013 10:41 AM LS19 6NH
153	Jul 24, 2013 10:39 AM LS19 6LR
154	Jul 24, 2013 10:39 AM Is19 6rg
155	Jul 24, 2013 10:36 AM LS19 6BX
156	Jul 24, 2013 10:34 AM LS19 6DA
157	Jul 24, 2013 10:31 AM LS19 6QQ
158	Jul 24, 2013 10:29 AM LS19 6QB
159	Jul 24, 2013 10:26 AM LS19 6LR
160	Jul 24, 2013 10:11 AM LS19 6LS
161	Jul 24, 2013 10:08 AM LS19 6NX
162	Jul 24, 2013 10:05 AM LS19 6RN
163	Jul 24, 2013 10:03 AM LS19
164	Jul 24, 2013 10:01 AM Is19 6qq
165	Jul 24, 2013 10:00 AM LS19 6LT
166	Jul 24, 2013 9:57 AM LS19 6LR
100	UI 27, 2010 3.07 AW LO13 ULA

167	Jul 24, 2013 9:54 AM LS19 6QQ
168	Jul 24, 2013 9:51 AM Is19 6jn
169	Jul 24, 2013 9:47 AM Is19 6pp
170	Jul 24, 2013 9:44 AM Is19 6jg
171	Jul 24, 2013 9:39 AM Is19 6pe
172	Jul 24, 2013 9:39 AM LS19 6BS
173	Jul 24, 2013 9:38 AM Is19 6sd
174	Jul 24, 2013 9:34 AM Is19 6hu
175	Jul 24, 2013 9:27 AM Is19 6dg
176	Jul 24, 2013 9:27 AM LS19 6RN
177	Jul 24, 2013 9:25 AM Is19 6ph
178	Jul 24, 2013 9:18 AM LS19 6NE
179	Jul 24, 2013 9:16 AM LS19 6NE
180	Jul 24, 2013 9:14 AM LS19 6NR
181	Jul 24, 2013 9:11 AM LS19 6SD
182	Jul 24, 2013 9:07 AM LS19 6BH
183	Jul 24, 2013 8:58 AM Is19 6jh
184	<b>Jul 23, 2013 3:39 PM</b> Is19 6pf
185	Jul 23, 2013 3:37 PM Is19 6ph
186	<b>Jul 23, 2013 3:35 PM</b> Is19 6II
187	<b>Jul 23, 2013 3:25 PM</b> Is19 6eu
188	<b>Jul 23, 2013 3:22 PM</b> Is19 6ku
189	Jul 23, 2013 3:19 PM Is19 6rg
190	Jul 23, 2013 3:14 PM Is19 6nh
190	Jul 23, 2013 1:37 PM Is19 6dg
192	Jul 23, 2013 1:29 PM Is19 6pg
193	Jul 23, 2013 1:26 PM Is19 6bs
193	<b>Jul 23, 2013 1:23 PM</b> Is19 6lt
195	<b>Jul 23, 2013 1:17 PM</b> Is19 6qu
195	Jul 23, 2013 1:17 PM Is19 6qu
190	Jul 23, 2013 12:28 PM Is19 6az
197	Jul 23, 2013 12:26 PM Is19 0a2
198	Jul 23, 2013 12:20 PM Is19 0er
200	Jul 23, 2013 12:22 PM Is19 0ig
200	Jul 23, 2013 12:22 PM Is19 0j2
202	Jul 23, 2013 12:06 PM Is19 6hd
202	Jul 23, 2013 12:00 PM Is19 6nd
203	Jul 23, 2013 12:02 PM is 19 0su Jul 23, 2013 11:20 AM poor survey!
205	Jul 23, 2013 11:19 AM Is19 6en
205	Jul 23, 2013 11:17 AM Is19 6qn
200	<b>Jul 23, 2013 11:16 AM</b> Is19 6jz
208	Jul 23, 2013 11:10 AM Is19 0j2
208	Jul 23, 2013 11:09 AM Is19 6eq
209	Jul 23, 2013 11:08 AM Is19 6ed
210	Jul 23, 2013 11:04 AM Is19 6ee
212	Jul 23, 2013 10:57 AM Is19 6rf
212	Jul 23, 2013 10:37 AM Is19 6ir
213	Jul 23, 2013 10:44 AM Is19 0j2
215	<b>Jul 23, 2013 10:43 AM</b> Is19 6rq
215	Jul 23, 2013 10:43 AM Is19 0iq
210	Jul 23, 2013 10:25 AM Is19 0jj
217	Jul 23, 2013 10:23 AM Is19 6lr
219	Jul 23, 2013 10:23 AM Is19 6lg
219	Jul 23, 2013 10:21 AM Is19 6ug
221	Jul 23, 2013 10:12 AM Is19 0a2
222	Jul 23, 2013 9:25 AM LS19 6EH
LLL	UI 20, 2010 3.20 AW LOTS OLIT

223	Jul 23.	2013	9:23	AM	LS19 6PD
224					LS19 6PQ
225					LS19 6LT
226	•				LS19 6EG
227	•				ls19 6dd
228	Jul 23,	2013	9:06	AM	LS19 6HU
229	Jul 23,	2013	9:03	AM	ls19 6ph
230	Jul 23,	2013	8:57	AM	LS19 6PE
231	•				ls19 6qb
232					LS19 6NH
233					BD10 0PH
234	-				
					LS196LG
235					LS19 6RQ
236					LS19 6LA
237					LS19 6EJ
238	Jul 23,	2013	8:46	AM	LS19 6EN
239	Jul 23,	2013	8:43	AM	ls19 6nt
240	Jul 23.	2013	8:39	AM	ls19 6qy
241					ls19 6qd
242	-				LS19 6HH
243	-				LS19 6JN
	•				
244	•				LS19 6JG
245	-				ls19 6dz
246	-				ls19 6la
247	Jul 22,	2013	3:22	PΜ	ls19 6pn
248	Jul 22,	2013	3:19	PΜ	LS19 6EL
249	Jul 22,	2013	3:17	ΡM	ls19 6qb
250	-				ls19 6sd
251	-				LS19 6HD
252					LS19 6JX
253					Is19 6rg
					•
254					LS19 6DQ
255					LS19 6DZ
256					bd10 0pp
257	-				LS19 6RL
258	Jul 22,	2013	2:56	PΜ	LS19 6QQ
259	Jul 22,	2013	2:53	PΜ	LS19 6NG
260	Jul 22.	2013	2:49	РМ	LS196
261	•				LS19 6EU
262	•				ls19 6ep
263					ls19 6bj
264					-
					Is19 6rl
265	•				LS19 6PW
266	•				Is19 6nx
267	•				LS19 6PQ
268	Jul 22,				
269	Jul 22,	2013	2:33	ΡM	BD10 0PN
270	Jul 22,	2013	2:33	ΡM	ls19 6dq
271					LS19 6LE
272					ls19 6bp
273					LS19 6EE
274					Is19 6hr
275	•				ls19 6hx
276					LS19 6QS
277					ls19 6sd
278	Jul 22,	2013	2:22	PΜ	ls19 6jb

279	Jul 22, 2013 2:21 PM LS19 6DD
280	Jul 22, 2013 2:20 PM Is19 6af
281	Jul 22, 2013 2:17 PM Is19 6rl
282	Jul 22, 2013 2:15 PM Is19 6el
283	Jul 22, 2013 2:08 PM Is19 6If
283	Jul 22, 2013 2:08 PM Is19 6dj
	, , , , , , , , , , , , , , , , , , , ,
285	Jul 22, 2013 2:02 PM Is19 6be
286	Jul 22, 2013 2:00 PM Is19 6nf
287	Jul 22, 2013 1:12 PM LS19
288	Jul 22, 2013 1:09 PM LS19 6SG
289	Jul 22, 2013 1:05 PM LS19 6JQ
290	Jul 22, 2013 1:00 PM LS19 6NR
291	Jul 22, 2013 12:56 PM LS19 6LP
292	Jul 22, 2013 12:52 PM LS19 6JZ
293	Jul 22, 2013 12:50 PM LS19 6RQ
294	Jul 22, 2013 12:46 PM LS19 6LR
295	Jul 22, 2013 12:46 PM LS19 6NG
296	Jul 22, 2013 12:46 PM Is19
297	Jul 22, 2013 12:43 PM LS19 6SG
298	Jul 22, 2013 12:43 PM LS19 65G
	-
299	Jul 22, 2013 12:39 PM LS19 6LU
300	Jul 22, 2013 12:38 PM LS19 6NE
301	Jul 22, 2013 12:34 PM LS19 6BH
302	Jul 22, 2013 12:33 PM LS19 6QR
303	Jul 22, 2013 12:31 PM LS19 6RA
304	Jul 22, 2013 12:29 PM LS19 6LR
305	Jul 22, 2013 12:26 PM LS19 6QP
306	Jul 22, 2013 12:21 PM LS19 6LT
307	Jul 22, 2013 12:20 PM LS19 6BN
308	Jul 22, 2013 12:19 PM Is19 6nr
309	Jul 22, 2013 12:19 PM LS19 6BA
310	Jul 22, 2013 12:17 PM LS19 6EU
311	Jul 22, 2013 12:17 PM Is19 6de
312	Jul 22, 2013 12:16 PM LS19 6EN
313	Jul 22, 2013 12:14 PM LS19 6JQ
314	Jul 22, 2013 12:13 PM Is19 6sb
315	Jul 22, 2013 12:12 PM LS19 6AX
316	Jul 22, 2013 12:09 PM LS19 6EF
317	Jul 22, 2013 12:08 PM Is19 6el
318	Jul 22, 2013 12:06 PM LS19 6LH
319	Jul 22, 2013 12:04 PM LS19 6QR
320	Jul 22, 2013 12:02 PM LS19 6SG
321	Jul 22, 2013 12:01 PM LS19 6
322	Jul 22, 2013 12:00 PM Is19 6de
323	<b>Jul 22, 2013 11:58 AM</b> Is19 6bj
323	Jul 22, 2013 11:57 AM LS19 6EF
325	Jul 22, 2013 11:56 AM LS19 6hh
325	
	Jul 22, 2013 11:56 AM LS19 6NE
327	Jul 22, 2013 11:55 AM Is19 6pn
328	Jul 22, 2013 11:54 AM Is19 6ne
329	Jul 22, 2013 11:53 AM LS19 6SD
330	Jul 22, 2013 11:52 AM LS19 6LU
331	Jul 22, 2013 11:52 AM bd10 0nx
332	Jul 22, 2013 11:51 AM LS19 6DZ
333	Jul 22, 2013 11:49 AM LS19 6SG
334	Jul 22, 2013 11:48 AM LS19 6en

335	Jul 22, 2013 11:46 AM LS19 6DZ
336	Jul 22, 2013 11:45 AM LS19 6NX
337	Jul 22, 2013 11:44 AM none given
338	Jul 22, 2013 11:39 AM LS19 6HS
339	Jul 22, 2013 11:36 AM LS19 6BH
340	Jul 22, 2013 11:35 AM LS19 6RL
341	Jul 22, 2013 11:34 AM LS19 6NH
342	Jul 22, 2013 11:32 AM LS19 6NH
343	Jul 22, 2013 11:31 AM LS19 6EF
	-
344	Jul 22, 2013 11:28 AM LS19 6DD
345	Jul 22, 2013 11:25 AM LS19 6HH
346	Jul 22, 2013 11:24 AM LS19 6EB
347	Jul 22, 2013 11:22 AM LS19 6
348	Jul 22, 2013 11:20 AM LS19 6QN
349	Jul 22, 2013 11:20 AM LS19 6RJ
350	Jul 22, 2013 11:19 AM LS19 6EQ
351	Jul 22, 2013 11:18 AM BD10 0PJ
352	Jul 22, 2013 11:17 AM LS19 6BB
353	Jul 22, 2013 11:16 AM LS19 6EV
354	Jul 22, 2013 11:15 AM LS19 6EL
355	Jul 22, 2013 11:14 AM LS19 6HD
356	Jul 22, 2013 11:13 AM LS19 6JZ
357	Jul 22, 2013 11:12 AM LS19 6RQ
358	Jul 22, 2013 11:10 AM LS19 6PR
359	Jul 22, 2013 11:08 AM LS19
360	Jul 22, 2013 11:06 AM LS19 6LU
361	Jul 22, 2013 11:06 AM LS19 6PG
362	Jul 22, 2013 11:04 AM LS19 6NF
363	Jul 22, 2013 11:03 AM LS19 6JX
364	Jul 22, 2013 11:01 AM LS19 6HB
365	Jul 22, 2013 11:00 AM LS19 6NQ
366	Jul 22, 2013 10:58 AM LS19 6BG
367	Jul 22, 2013 10:56 AM LS19 6EN
368	Jul 22, 2013 10:55 AM LS19 6PA
369	Jul 22, 2013 10:55 AM LS19 6JQ
370	
	Jul 22, 2013 10:49 AM LS19 6LS
371	Jul 22, 2013 10:47 AM LS19 6PA
372	Jul 22, 2013 10:47 AM LS19 6LT
373	Jul 22, 2013 10:40 AM LS19 6SG
374	Jul 22, 2013 10:40 AM LS19 6EQ
375	Jul 22, 2013 10:37 AM LS19 6EB
376	Jul 22, 2013 10:36 AM LS19 6EF
377	Jul 22, 2013 10:36 AM LS19 6LL
378	Jul 22, 2013 10:34 AM LS19 6NH
	•
379	Jul 22, 2013 10:32 AM LS19 6PN
380	Jul 22, 2013 10:31 AM LS19 6HD
381	Jul 22, 2013 10:30 AM LS19 6HD
382	Jul 22, 2013 10:29 AM LS19 6HF
383	Jul 22, 2013 10:29 AM LS10 6PN
384	Jul 22, 2013 10:25 AM LS19 6AX
385	Jul 22, 2013 10:24 AM LS19 6NE
386	Jul 22, 2013 10:24 AM LS19 6EH
387	Jul 22, 2013 10:21 AM LS19 6LH
388	Jul 22, 2013 10:21 AM LS19 6RG
389	Jul 22, 2013 10:19 AM LS19 6NE
390	Jul 22, 2013 10:17 AM LS19 6ES

391	Jul 22, 2013 10:16 AM LS19 6EL
392	Jul 22, 2013 10:16 AM LS19 6HB
393	Jul 22, 2013 10:13 AM LS19 6RA
394	Jul 22, 2013 10:13 AM LS19 6LU
	-
395	Jul 22, 2013 10:10 AM LS19 6QP
396	Jul 22, 2013 10:07 AM LS19 6PH
397	Jul 22, 2013 10:07 AM BD10 0PS
398	Jul 22, 2013 9:59 AM LS19 6EH
399	Jul 22, 2013 9:54 AM LS19 6EN
400	Jul 22, 2013 9:54 AM LS196JZ
401	Jul 22, 2013 9:51 AM LS19 6LL
402	Jul 22, 2013 9:50 AM LS19 6QQ
	-
403	Jul 22, 2013 9:48 AM LS19 6ND
404	Jul 22, 2013 9:43 AM LS19 6NH
405	Jul 22, 2013 9:41 AM LS19 6LT
406	Jul 22, 2013 9:37 AM LS19 6QB
407	Jul 22, 2013 9:33 AM LS19 6PN
408	Jul 22, 2013 9:33 AM LS19 6LL
409	Jul 22, 2013 9:30 AM LS19 6EU
410	Jul 22, 2013 9:27 AM LS19 6PZ
411	-
	Jul 22, 2013 9:23 AM LS19 6BW
412	Jul 22, 2013 9:19 AM LS19 6EL
413	Jul 22, 2013 9:18 AM Is19 6ry
414	Jul 22, 2013 8:13 AM LS19 6RG
415	Jul 22, 2013 8:10 AM LS19 6EL
416	Jul 22, 2013 7:59 AM Is19 6rg
417	Jul 22, 2013 7:53 AM Is19 6LL
418	Jul 22, 2013 7:50 AM Is19 6sg
419	<b>Jul 22, 2013 7:48 AM</b> Is19 6rj
420	Jul 22, 2013 7:46 AM IS19 6IJ
421	Jul 19, 2013 2:41 PM LS19 6LU
422	Jul 19, 2013 2:38 PM LS19 6QU
423	Jul 19, 2013 2:32 PM LS19 6RN
424	Jul 19, 2013 2:29 PM LS19 6SD
425	Jul 19, 2013 2:25 PM LS19 6EN
426	Jul 19, 2013 2:22 PM LS19 6QQ
427	Jul 19, 2013 1:56 PM LS19 6LS
428	Jul 19, 2013 1:54 PM LS19 6QG
429	Jul 19, 2013 1:51 PM LS19
430	Jul 19, 2013 1:49 PM LS19 6EN
	•
431	Jul 19, 2013 1:46 PM LS19 6LR
432	Jul 19, 2013 1:31 PM LS19 6BG
433	Jul 18, 2013 4:14 PM LS19 6BE
434	Jul 18, 2013 4:09 PM LS19 6EF
435	Jul 18, 2013 4:00 PM LS19 6NE
436	Jul 18, 2013 3:54 PM Is19 6nt
437	Jul 18, 2013 3:51 PM Is19 6It
438	Jul 18, 2013 3:46 PM Is19 6ef
439	Jul 18, 2013 3:38 PM Is19 6en
439	
	Jul 18, 2013 12:07 PM LS19 6BR
441	Jul 18, 2013 11:09 AM Ls16 7jl
442	Jul 12, 2013 11:59 AM LS19 6BJ
443	Jul 12, 2013 8:42 AM LS19 6NR
444	Jul 12, 2013 8:38 AM LS19 6QB
445	Jul 11, 2013 9:48 AM Is19 6en
446	Jul 11, 2013 9:41 AM LS19 6RG

447	Jul 11, 2013 9:09 AM LS19 6LR
448	Jul 11, 2013 8:56 AM LS19 6NJ
449	Jul 10, 2013 2:25 PM LS19 6LG
450	Jul 9, 2013 8:49 PM LS196JJ
451	Jul 9, 2013 4:51 PM LS19 6QY
452	Jul 8, 2013 8:47 PM LS19
453	Jul 2, 2013 7:22 PM Is19 6dn
454	Jul 2, 2013 3:16 PM LS19 6BS
455	Jun 27, 2013 10:53 AM Is18 1EP
456	Jun 26, 2013 12:34 PM LS19 6EL
457	Jun 23, 2013 8:38 PM LS19 6NJ
458	Jun 23, 2013 8:25 PM Ls19 6nj
459	Jun 22, 2013 8:45 PM LS19 6EL

## nments

None until infra village identity first time buyer affordable	greenspa ce
x	
as it will lose its vx	
as it will lose its vx eas that will take away our beautiful countryside each feel and to keep x	x
S	
t time buyer ir family but not large luxury housing or x as conserved	x
x	x
X X	
X X	
nd to limit the lev x	
x	

## ly affected by any x

- x
- x x x x
- x

## cial price for those who have lived x

x

x nily housing

- x
- x x
- x

х		
to safeguards co	ЛХ	
Y		
x		
x prity, too many co	ouncil houses transferred to private x	
	greenfield and greenbelt e.g. Billing, Cragg Woo x	od R x
re are too many		
x x		
	x	
housing x	X	
ig is best sited ne	x. ex	
ıral feel		х
x		
encroachment		x
x		
x		
eople buying up a	and renting out at extortionate prices	
velopment 1g will spoil the v	x ⁄i x	
	x	

х

х

x		
X		
x		
X		
Х		
awdon, it will spoix		
	x	
	X	
x		
х		
X		
Х		
X		
х		
laara	X	
loors x	x	
x		

x x

x ats

x

x of community with provision for young singles, families and pensione	ers 0 1
x	1 1 1
has been a lot in the last 20 years houses	0 0
x	0 1 1
	1 1 1
x	1 1 1
	0 1 0
x	1 1 1
es x	0 1 1
x Leeds conurbati x	1 1 1
	1 1 1
	1 1
	1 1 1
x	1 1 1
x	1 1 1
x	1 1 1
x x	1 1 1
x x	1 1 1
x	1 1 1
	x 1

						1
						1
х						1
						1
						0
х						1
х						1
						1
						1
w remaining	gree x					1
	58	19	1	4	10	

nments

renovation	village	brownfield	greenspace
x			
only	x	x	
		v	
nfields		x	
meius		x x	
<b>x</b>		x	
scale to retain the	he nature of the v	illage x	
w houses in raw	don	х	x
		х	

d green areas x x

х

х

x ture/environment/road access x x

nvironment x

x

out

х

+ scale developments are not supported by infrastructure

ouses are built

х

dentists, schools) can cope

эd

sed

iped x

ich year

n site size


х

ngth of Rawdon with A65 and school traffic at peak periods d not interfering with the areas of natural beauty

х

and appropriate sites


are sold out and the infrastructure improved, build should stop



are usually small.

They seem to remain	under construction for	r years, and t	he homes seem to	o be very	rcrammed into the ٤
6	2	20	6	131	

greenbelt	greenfield ok	none	unusable
stand			х
			х
		X	
		х	
		x	
		X	
d by so many p	eople use this loc	ally for leisure it v	N' X
eld and green be			х
		Х	
		х	
			х
X			
х		X	
		X	
		X X	
		^	



 $\ensuremath{^{\text{rges}}}$  with Yeadon on one side and horsforth on the c x

х

	х			
х				
uses	х			
	Х			
vdon	х			
Rawdon cannot support any	/ furthe x			
		х		
	х			
	х			
	х			
		Х		
		х		
Х				
Y.	х			
Х	х			
ts as we have nearby an ai		rium in a c x		
	х			
	х			
	x			
	х			
already over stretched	х			
		х		
	Х			
	х			
		x		
		х		
10	3	51	20	107

ousing

new house adds one or two cars to the streets, + the place is already overwhelmed with traffic

It around here-see answer to question 2. If the greenfield sites of Rawdon are built on then its country a

t include solar panels for electricity and heat. Water tanks underground for "brown water" to flush loos.

naintained - not red brick and modern garish structures that are completely out of place. Leave architec

lings

neral traditional materials are more in keeping with an area, and modern materials and architecture ca

Categories	3.	Categories	transport	schools	doctors	other
roads			Х			
ר feel" to develo	p ensure new bui	lds fit with existing	j x			х
sport	more double ye	llow lines near sc	hx			
	more doctors		х	Х	Х	
	more bus route	S	х	Х		
and dental provi	s avoid clogging	up current roads b	y x		Х	
ntists				Х	Х	
on of school pla	c increased, pern	nanet protection for	D X	Х		х
	infrastructure s	uch as access, roa	ЭX			
				Х		
	•	58, green lane + tl	пх			
equate off street			Х			
		g should be consid				х
•	• •	ne area has reach				
imenities, shops		chools for childre		Х		
		ment - more doct	OX	Х	Х	
us down a65 to	leeds		Х			
ion etc			Х			
sing	•	friendly - eco hou	SX			х
	natural envirom		х	Х		х
al dental practice		ays and public tra	a x	Х	Х	
	doctors		х	Х	Х	
		or young people/te	et X			
	s school spaces a		Х	Х	Х	
on at rodley/calv	r€invest in school	s, healthcare cent	tr x	Х	Х	
			Х			
sport	better schools		Х	Х		
			Х			
		re of Rawdon Villa	ι(X	Х		
• •	h surrounding dw	-				х
	t more housing for	•				х
geries	thoughts to be o	given to the traffic,	, х	х	х	

у

sport links	infrastrure - traffic flow	Х	Х		
	havailability of school places shold		Х		
	narrowing of footpaths (pavemen	•			
-	g depending on amount - new scho		Х		
asures on rat ru		х			
by developers	greater local school provision	Х	Х		
tops and bus ro		х	Х		
es	school places	X	Х		
)ls	build more surgeries (doctors and		Х	Х	
needed	where has store and have a solution	X			
	e more bus stops and busses need				
er reureu/minnin	eprice range to include part-owner	SX			X
	mara ashaala	×.	v		Х
	more schools	X	х		v
limited	doggy bins	X			X
mmeu	quality materials must be used railway station	X			Х
ound it	Tallway Station	x x			
<ul> <li>between rawdo</li> </ul>	n & veadon	x			
ctors	make sure that the infrastructure		v	v	
CIUIS	no		Х	Х	х
	resident street signs and fines/nc	it v			^
and stops	resident street signs and imes/ne	X			
•	(make sure adequate services - a		ned in this a	irea	х
-	ties should be improved	X		lica	x
parking	move/improved public transport	x			^
nool places	improved bus service	X	х		х
		x	X		~
port through raw	d let police know where rawdon is	X			х
places required		х	х		~
• •	າະ quality of construction and layout		A		х
te					x
-	an't take more traffic	х	х		
-	t increased school & health provisi		X	х	
ons	avoid a65	X			х
	more school places	х	х	х	
in existing style	s schools to be developed	х	х		х
5,	consideration of existing residence		х		х
ationof the extra	tistyle of housing	х			х
ng	keep green spaces	х			х
_eeds	resident only parking areas	х			
	bus stops/services	х			
		х			
	no wind turbines				х
ıtilised	conservation areas are protected	х			х
		х	х		
sport links within	n another post office	х			х
ansport	drainage	х	х		х
lit under Highwa	y Impact on infrastructure (schools	, X	х		х
	recreation spaces		Х	Х	х
	traffic control	х	х	х	
	better roads	х	Х	Х	
ds	more traffic lights	х			
sport	residential streets not used as rat	t x			
	doctors/dentists	х	х	х	
and medical etc	pplanning permission for lower de	nx	х	Х	х

	doctors	Х	х	х	
าtร	schools	Х	х		
					х
		х	х		
h all properties	it would be good to have more de	t x			х
ansport	doctors/dentists	х	х	х	
sion	leisure facilities	х			х
		X			
	doctors overstretched	x	х	х	
tenance		x	X	X	
ady nightmare		x			
auy nightinale				v	
		X		х	
		х			
	shops		х	х	
		Х			
			х		
	railway station	х			х
	doctors	Х	х	х	
	traffic control	Х	х		
ng	schools	Х	х		
		х			
		х			
	room on the A65	х	х	х	
		х			
	adequate off street parking	х			х
ation of neighbou	i improved safety of town st	х			х
	adequate off street parking	X	х	х	
	roads	x	x	X	
	limit development	x	x		
rium	shops		^		v
mum	shops	X			Х
Dradfard Harra	Pue park and ride facility to acco	X			
	e Bus park and ride facility to ease				
Cemetery Road	-	х			
roved	off street parking	Х	х		х
ontrol	improve leisure faciltities	Х			х
					х
					х
ansport	airport access	Х			
		х			
		Х			
					х
; - no more build	facilities for children - playing area	X			х
	school and shops	х	х		х
nics needed	more traffic calming measures ne	(X	х	х	
supermarket ma	ybe	х			х
geries	better roads	х	х	х	
0	infrastructure	х	х	х	
) grow vegetable	bus stops and small food shops				х
ing/widening or		х			
iltities			х	х	
ads already gridl	ocked	х	X	X	
is not in keeping		~			х
	d roads need to be widened/extended	(Y	х	х	~
	is strict control over airport use and		^	^	v
	schools		v		X
ies	5010015	X	х		Х
airport		х			

ver crowded A65	schools	x	х		
	sheltered accomodation	x	x		х
ng	bus stops/services	x			
-	If LCC want to extend Rawdon by	population then i	it needs pro	visions sto	r x
ng	no blocks of flats	x			х
ng	doctors/dentists	х		х	
to reduce road tra	a car parking to avoid roadside park	X			
	room on the A65	Х			
countryside	the wildlife it would affect	х			Х
	Disabled access	х			Х
rovement - less a	•	х			
cilities	Measures to ease gridlock on loca		Х	х	
-	More facilities needed doctors/de		Х	х	
now to be proper	l schools, doctors	X	X	х	
	schools	X	Х		
monto	in character ie no' affordbale hous	X			X
ments increase	all large green spaces should not				X
	roads	•	v		х
<ul> <li>congestion</li> <li>congestion</li> </ul>	should not extend beyond current	X	Х		х
Congestion	recreation spaces	x	х		x
	recreation spaces	x	x		^
	in keeping with local area	x	~		х
	no large developments	x			x
	schools	x	х		~
	ammenites	X	X		х
		х	х		
outes		х			
flow to be proper	lroads	х			
	ammenites		х		х
al to residential	traditional materials to maintain lo	х			х
	doctors	х	Х	х	
	maintain primium/ high quality rep				Х
	no development on greenfield or g	greenbelt	Х		Х
					Х
	public transport	х		х	
	public transport	х			
	public transport	X	Х	X	
vin lorgo dovoloni	adaguata off streat parking	X		х	
in large develop	r adequate off street parking ammenites	X X	х		
airport	new primary school and superman		x		
•	adequate off street parking		~		х
	schools	х	х	x	~
ton Lane		X	~		
	doctors/dentists	x	х	х	
	roads	х	х	х	
		х			
affic which is ridi	culous	х			
nning regs	brownfield only	х			х
	doctors	х	Х	х	
transport eg more	improved parking to access shops	x	Х		х
					х
een houses	1 5 ,	х			х
ients	greenbelt and agricultural land no		Х		х
n Lane	protect billing and Layton Lane	х			х

s) in new builds (ids				x	x x
	must have larger gardens, no ta	rm x			х
emost	traditional materials to be used	х			х
irking near schoo	bls	х			
	improved alternative routes to L	eex	х		
rvices	RESTRICTIONS ON rAWDON	TCx	х		
r increased popu	l increased control of local traffic,	ie x	х		
esent and future	build with materials in keeping w	vit x			х
•	c developer should contribute to p		ore user frie	endly/afford	lax
-	allocating/protecting greenbelt -				х
provision	improvements to local amenities	S a X	х		х
kids		х			х
	mobile fish and chip	х			х
routes and buses		х			
	shops	х	х		х
ities	improved public transport	х			х
)S	childrens paly	X	X		Х
	shops	X	X		х
	congestion	X	х		
anart	railway station	X			
sport	rate incentives for small individu				
ists	road planning to reduce conges		Х	х	v
		x	v		Х
		x x	Х		
jn	affordable housing to be shared				х
3.1	better transport links	X	х	х	^
ud-terbine on billi	i Access bus providing integrated		~	~	х
	doctors/dentists	x	х	х	~
ads	additional school places and me		x	x	
hould be protecte	-	X	X	~	х
•	t speed reduction measures to be		х		
·	public transport	х	х	х	
		х			
aire valley		х			
-		х			
J		х			
pace and landso	ape	х			
	new housing not to overshadow	OX	Х		
	doctors	х	х	х	
ansport	leisure facilities	х			х
					х
		X			
events - Greena	more children's play areas/seat	-	seniors	х	х
	have in a shaved bland with a we	X			
ng	housing should blend with surro				х
		X			
	health services	x x		v	
	new roads to be built to revieve		х	X X	
hads and access	number of units per site	X	^	^	х
	shops	x		х	x
o be put into syst	tem - guided bus lanes	x		~	~
	(More schools would be needed	x	х	х	
•	n Extend local schools for more s		x		

services	enough school places?	х	х		
ation	minimal disruption				х
nks		Х	х		
icilites for existing		Х			
	Shops to service the sites	Х			х
	s to the airport via other routes	Х	х		
	A65 at peak times - how long will i				х
	s a nightmare to drive along at time	X			
is way too much	traffic	х	х	Х	
		х	х		
to and from sites	build where existing access can b	Х			
	GP services	х	х	Х	
available ie no ne	no impact on current servcies				
¥S	more doctors/dentists	Х	х	Х	
	spread over a mix of locations				х
	water supplies	Х	х		х
lool places	Access to GP services	Х	х	Х	
ng school facilitie	new roads	Х	х		
ces for more resi	more bus stops and busses neede	x			х
hip property to en	good bus services	х			х
rk	sufficient parking	х			
field and green be	elt	х			х
th clinic	a better bus service for the "village	X	х	х	
agement eg traffi	parking must be off road	х			
iousing sites		х			
or two cars	no high density housing or flats	х			
;	bigger schools to accommodate m	x	х		х
t enviorment - ie r	consider the impact on natural env				х
1 imporved	improved public transport buses a				
		X			
haracter of rawdo	on	X			х
1 on A65		X	х		
					х
		х			x
ing		x			x
ing		x			~
road and A65 cor	more school places needed to cat		х		
ered			x		х
cica	more childrens crossings	х	Λ		^
		X			х
vided or money fo	more doctors, dentists etc to care	x	x	х	^
	Abandonment of proposed 20mph		Λ	~	х
	reliable bus service to leeds and n				^
	Fewer pubs and charity shops	X	х		х
Incline natrols rou	good access to main roads from n		^		
	good access to main roads nomin		v		X
	more bus routes are needed	v	X	v	Х
		X	х	Х	v
udan	safety	х			X
vdon	upport only further development	X			Х
	upport any further development	X			
buildings	consideration on traffic flow	х			Х
•	Is drive as do all other residents				Х
s - airport	non use of green belt	X			Х
	parking	х	х		
	access to ham road a65 (gridlocke				
s ect so not a cor	if possible walking distance from s	X			

		х			
hildren could att	eadd shops, community buildings	ax	х		х
					х
fic on small road	ls	х	х		
		х	Х		
a mana ant	there should be non built	X	х		
ansport	mroe car parking, too much on ro				v
j provision	establish community buildings as a affordable housing to be sold to f		nov	х	X X
entage of anrou	-	X		^	^
using	not built on the Billing	X			х
g	plus what will be done about extr	rax	х	х	
ocal infrastructu	Maintenance of demographic/aff				х
	eadon - Rawdon	х	х		
g at horsforth sta	a Astronomical car parking in leed	s x			
<et< td=""><td>walk in medical centre</td><td>х</td><td></td><td>Х</td><td>х</td></et<>	walk in medical centre	х		Х	х
					х
	_	х			
	more buses	х			х
uld incorporate s	s maintain public footpaths i.e. free	e x			х
turo i o roundob	Dentists		X	Х	
	c parking provided adequate school places and imp	X	x		
sport	a more doctors/dentists	X	x x	х	
	er more control on parking around s		^	^	х
more your one	bus stops	X			~
		x			
medical provisio	on		х	х	
, ols	parking facilities for school	х		х	х
	Footpath links	х			х
be provided	parking	х			х
	no building -				х
ff points to local		х	х		
ticularly Horsfor	th roundabout	х	х		
		х			
	room on the AGE	X		×.	
I road access/ne	room on the A65 t improve local amenities to reduc	X	x	X	
ings	public transport	X	х	х	
nigo		X			х
chools, doctors,	e parks and green spaces made av	VEX	х	х	x
, ,	another doctor practice	х	х	х	
у					х
-	better transport links	х	х		х
etc to be built		х	х	х	
			х		
	traffic calming	х	х	Х	
le to cope with e		х	х		
streets	more landscaping/ grit bins	х			х
	speed bumps	х			Х
	hus stops	v	v		X
ore shops, nothi	bus stops ng in rawdon	х	x x		X X
ore shops, notin			~		x
st have services	access	x			x
	increase in school places and pr		х	х	~
	i i linere ma bi				

<ul> <li>OF AVAILABLE SASSESSMENT OF MEDICAL S</li> <li>provision</li> <li>oper contribution no "super executive' type house</li> </ul>	х	x res	х	x x x	
doctors	х	х	х	X	
ap between Raw school provision	x	x	~	х	
nust be approved traffic congestion must be eased		x		^	
hust be approved traffic congestion must be eased		*		V	
a should be in plaCV/CN/C in the area should be	he owere and	no ivot with	in o milo ro	X	
e should be in pla EVERYONE in the area should l		•	in a mie ra	ulus x	
oads to reduce traffic problems	X	Х			
ure (schools, doc New trffic measures to ease roa		Х	х		
lawdons roads	х				
reas upgrade schools	х	х		Х	
s leave green spaces and local wa		х		Х	
s and medical ser no loss of greenbelt nor threat of	fix	х	х	Х	
				Х	
es ASIternative route to LBA	х	х		Х	
Ire already at cap The A65 and the Horsforth round	dax			Х	
j - at least 2 plac: Low density	х			х	
acilities	х			х	
al medical facilitie Railway station	х	х	х		
greenfield or gre Small, traditional style sites in ke	eex			х	
n any green land or current greenbelt				х	
Decent sized gardens or green s	space surroun	dina		х	
A65 and Harrog loss of wildlife habitat	X	5		X	
onal facilities	x			x	
prove park faciliti Every home to have trees plante		or develope	er navs for tr		
ots so as not to cramm	a in galacits			x	
		333	162	81	170
		555	102	01	170

Greenfield sites Cragg Wood	Knott Lane	Ivy House	Layton Lane	Canada Road	All sites
X					
					х
x					
x					
			х		
x					
х					
х					

Х

pment as it can stand, the roads are congested particularly horsforth roundabout which has  $\boldsymbol{x}$ 

# X X

x x x

### x protection Rawdo x

- x x x x
- x
- X
- x
- x
- x

## street

х

- x x
- x
- x
- x
- x x

- X X
  - x
  - x

  - Х
    - - x x
        - x
  - - x
      - .

		x		
х				
				х
х			x	
ies	and jobs - to offer "on the job" training to youth/unemployed			x
х				
				х
х				
х				
	Х			
х				
x				Х
			х	
x x				
	v			
	X		х	
x x				
х				
	X	х		
		x	x	
		x		
	х	~	x	
	x			х
x x				
х	v	~		
	x	x x		
				Y

х

# x

x x x

pment Site near Airedale

X

х

x x x

x x x

hout any further development

x x x x

x

x x

x

x x x x x x x

> x x x

х

x

x

x

х		
	Х	Х
х		

ected. as a resident of 30 years rawdon is in danger of becoming heavily over crowded. traffic is alread

#### х

t further strain on local services and increase traffic problems x

	~		
х			
			x
х	x		
	A		

х	
Y	

	X	
x	x	
<b>A</b>		
	x	

			х
x		х	

х		

x			

х			
Х			
х			
х			

x x

х

# ith housing either side of knott lanex

	side of knott lan	€X		
Х		x		
		*		х
х	x			
v				х
Х				
				х
Х				
			x	
				х
х				
х				
х				
X				
х				
Х				
Х				
Х				
х				

x x

	х	x	
		х	
х			
х			

## it adequate

x		
х	х	

x

x x x

# х

- х х х
- х

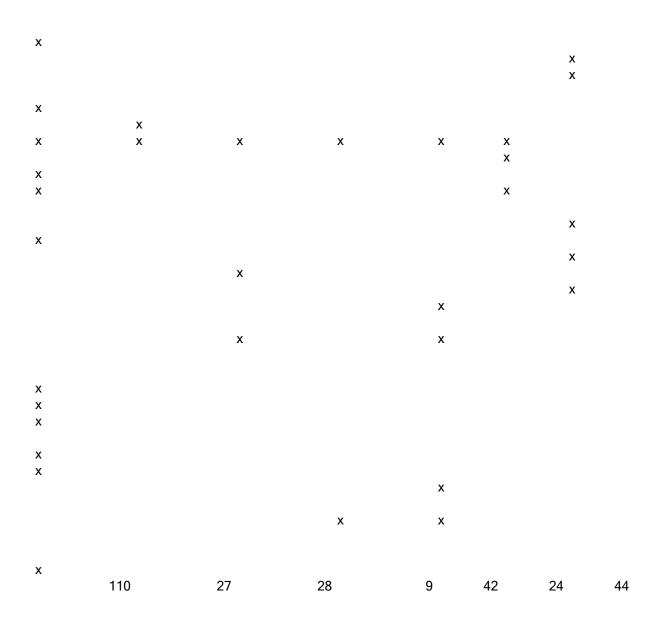
# with the developments in Guiseley & Menston

- х х
- х
- ng in Rawdon
- х х х х
- х

- х
  - - х
      - x x
    - х х х х
      - х х
        - Х х

х х х х х to housing and sound engineering reasons why there must be no development х х х х х х х ew single infills х х х х х х х х Х х х f natural beauty and places of safety for wildlife. More development will destroy this. х х х х х x x х х х х Х х х х х х х х

х



ing in appropriate position and brownfield

roperties however (already being built!)

council restore the derelict house at the entrance to micklefield park on the a65 for use as apartments

Lt I would be against the loss of allotments, nurseries etc. Area 9 could be sympathetically developed to

tra housing and business premies erected in the past. With all othe rbuilding work to be yet carried out

on A 65 - I am sure that no one looks at this from a local or council level - what will happen to Rawdon

e starting to have to look at green belt then we are FULL and cannot possibly accomodate more housin

ple. Self contained, not impacting on existing dwellings and with good road links.

d be ruined by over-development

Not suitable for housing	i nis site snouia be protected from building	I his site is suitable for	Response Count
74	158	4	430
39	395	0	452
80	194	0	434
48	131	3	425
68	92	4	420
90	147	3	437
89	156	3	438
52	83	1	376
34	66	5	374
	ans	wered question	458
	SI	kipped question	28

#### lopment. What are your views on the suitability of these sites for

can't parish council do more to point out large areas in south leeds available for meeting govt housing

available space. Even when complete they seem to struggle to sell, and there are always many for sa

appeal will be lost as it becomes engulfed in the never ending sprawl of Leeds. Trying to cram more h

: in Guiseley and Menston especially enough is enough. The A 65 is already bottlenecked and needs

g which is NOT for local people but is to solve the housing crisis of an over population of immigrants

le boards up around them permanently. Fewer, smaller, individually styled properties seem to be mu

nousing into what small areas are left within existing sites would again require better infrastructure that

an we have, and add to the problem of overpopulation.